Draft



KINGDOM OF CAMBODIA

Overview on Transport Infrastructure Sectors in the Kingdom of Cambodia



2010

Infrastructure and Regional Integration Technical Working Group (IRITWG)

Contact address:

IRITWG Secretariat 4th Floor, Eastern Building, Ministry of Public Works and Transport Tel. 855 23 724 565 E-mail: <u>psovicheano@online.com.kh</u>

Preface

The Infrastructure and Regional Integration Technical Working Group (IRITWG) is proud to publish the 3rd edition of the "Overview on Transport Infrastructure Sectors in the Kingdom of Cambodia."

The 1st and 2nd editions were published as of January 2008 and January 2009 respectively with the following purpose: (1) To prepare a strong basis for the future planning in the transport infrastructure sectors. (2) To share the basic information and the overall picture concerning the transport infrastructure sectors among the related organizations, development partners, etc.

Publication of the 1st and 2nd edition has achieved a huge step forward and has been appreciated by both public and private sectors as it were the only official documents that briefly illustrate the whole transport infrastructure sectors in Cambodia.

As the infrastructure development in Cambodia is so rapid that the IRITWG has been aware of the necessity of updating the "Overview on Transport Infrastructure Sectors," and thanks to the effort of all stakeholders, the 3rd edition in 2011 is now available in your hand.

We hope that this new edition will be useful for planning and implementation of transport infrastructure development in Cambodia, and we will put forth our best endeavors to continue to provide and improve next updated versions.

Chair of the IRITWG

Lead Facilitator of the IRITWG

H.E. Tram Iv Tek Minister of Public Works and Transport **Mr. Suzuki Yasujiro** Chief Representative, JICA Cambodia Office

TABLE OF CONTENTS

1. Roads	1
2. Railway	18
3. Maritime and Ports	23
4. Inland Waterway	35
5. Air Transportation	41
6. Cross Border Transport	46

1. ROADS 1.1. BACKGROUND

During the 1980s the state had a monopoly on all commercial transport, including goods and passenger transport. The services were run by state enterprises. Some enterprises were national and supervised by the Ministry of Transport, Post and Tele-Communication (MTPT) or provincial government.

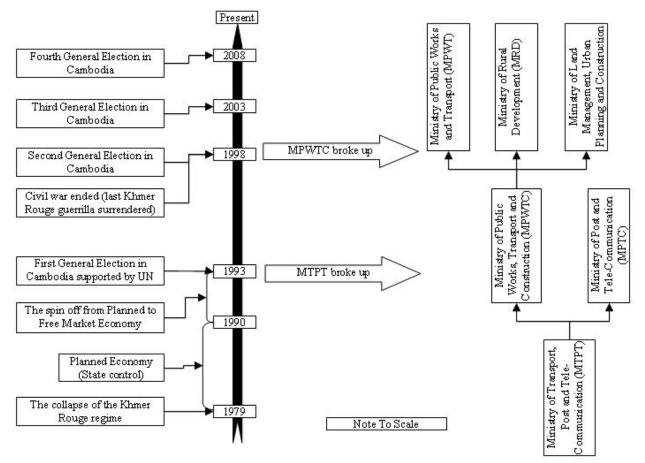


Figure 1-1: The evolution of MPWT

In late 1980s and early 1990s, the government policy evolved from planned to free market economy. Private company dealing with transport, infrastructure construction/rehabilitation emerged and state controlled enterprises lost out very fast and most have since been privatized or been dissolved. The change had also been seen at the ministry level both during the first general election in Cambodia in 1993 and also in the second general election in 1998. In this evolution, as shown in Figure 1-1, the MTPT had been divided into four ministries:

- Ministry of Post and Tele-Communication (MPTC): in charge of Mail and electronics communication
- Ministry of Public Works and Transport (MPWT): in charge of Nation & Provincial Road, Inland and Maritime transport, Railways and Airport¹
- Ministry of Rural Development (MRD): in charge rural road
- o Ministry of Land Management, Urban Planning and Construction.

In conjunction with political stability and with the support from international community, Cambodia's infrastructure has been seen growing rapidly: Numbers of National Roads have been rehabilitated/asphalted, Bridges have been constructed and similar development trend has been seen in other transport sectors. The negative outcome of this development could be seen in the increase of road accident and the abuse of overload transport, where the government had taken measure to tackle these problems seriously.

¹ This task is shared with State Secretariat of Civil Aviation (SSCA)

1.2. Asian Highway: Cambodia

A Cambodian road network is part² of the Asian Highway (AH) No.1, No.11 and No.123. AH No.1 is the longest route of the Asian Highway Network, running 12,845 miles (20,557 km) from Tokyo, Japan via Korea, China, Southeast Asia, India, Pakistan and Iran to the border between Turkey and Bulgaria west of Istanbul.

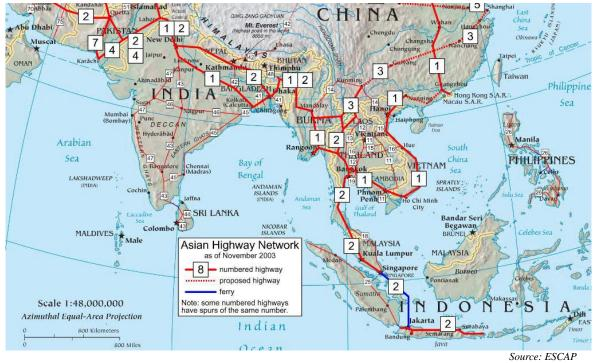


Figure 1-2: Asian Highway

1) Roads, bridges and ferries

The road network in Cambodia consist of 5,205km National Road (2,119km are 1^{st} digit and 3,086km are 2^{nd} digits), 6,413km provincial road and 33,005km rural road (as of September 2010). The National Road are mostly primary road network links Phnom Penh to provincial capitals and important centers of population and economic activity. Most roads were constructed in the 1920s and 1930s to serve light vehicular traffic. Originally about 2,400 km of the national road network was paved with asphalt or bituminous material, but over the years, through negligence (due to civil war from 1970 – 1998) and the effects of flooding and traffic, much of this pavement has disappeared. The maximum Gross Vehicle Weight (GVW) allowed on Cambodian roads at present is 20 tonnes. Ferries are operated by The Ministry of Public Works and Transport at key locations: NR 1: Neak Loeung, NR 6A: Prek Tamak, Prek Kdam (until April 2010). Other river crossing services are operated by local authorities/private.

2) Road traffic and transports

a. Passenger transport

Passenger transport suffers from a lack of adequate vehicles. Motor cycles with or without trailers carry significantly more passengers than private cars and pick- ups, although mainly for short distances. Most motor cycles are small, with cylinder volumes in the range 70-100 cc. Shared taxi is the predominant mode for public transport, with some 50% of the total number of passengers -km on the primary roads. Older, medium size saloon cars are used for the purpose and carry an average of no less than seven passengers. Most of the remaining such traffic is carried by converted pick-ups, with an average seating capacity of 12 and an average occupancy of 11 passengers. Regular buses are very few even though there is an obvious market. The state Passenger Transport Company has a de facto monopoly and provides some services along Roads 1 a 7, using mainly Soviet PAZ buses with 23 seats. The average occupancy rate for these buses is about 60%, very much less than for the private taxis.

² Cambodia occupied 1,339 km out of 140,479 km of total AH (Source: Wikipedia, 2010)

b. Goods transport

Most vehicles for goods transport as observed on the primary roads were imported during 1980-1991 under a favourable trade agreement with former Soviet Union. The main types are MAZ, with two axles and an eight tonne nominal load capacity and KAMAZ with three axles and a ten tonne load capacity. On average for the main road network two-axle trucks constitute about half of the fleet and carry about one third of the goods volume in tonne-km. On Road 4, in particular, many three-axle trucks also pull trailers for an additional ten tonne capacity. The maximum size of trucks is formally restricted by the general 20 tonne limit for the gross vehicle weight, and further by the load restrictions for individual bridges. Larger trucks, such as articulated vehicles, are very few. There is still no organized import of new trucks, as there is for light vehicles. The legislation relating to commercial transport services was liberalized in 1990. Operators have to be registered as businesses, for tax purposes, and need a license issued by the transport department of MPWT. According to MPWT such licenses are normally granted to all applicants on payment of a small fee.

c. Traffic volumes and characteristics

There have been few systematic traffic studies in Cambodia since the 1960s. Traffic counts at some forty different sites, covering one day at each site, were conducted by MPWT in 1993. Few road sections outside the main urban areas have traffic volumes exceeding 1,000 vehicles per day and none more than about 3,000 (excluding motor cycles). The average for all primary roads is some 500 vehicles with four or more wheels, plus 1,600 motor cycles per day (weighted average for Roads 1- 7). However, this average includes long sections of Roads 6 and 7 which can hardly be passed at all at present. The composition of traffic is similar along most main roads, except where the road or bridge conditions limit the use of some vehicle types. The number of motor cycles with or without trailers is generally two to five times the number of vehicles with four or more wheels. Of the light vehicles, about half are shared taxis or public passenger vehicles. Heavy vehicles constitute 10-20, of the total traffic flow excluding motor cycles.

d. Origins and destinations

About 80% of all long distance (inter- provincial) transport of both goods and passengers, observed in the origindestination survey, was either to or from Phnom Penh. The aggregate figures for the whole country are likely to be somewhat lower, but the results clearly show Phnom Penh's dominating role in the economy. However, there are also substantial inter- provincial movements between the north- western provinces of Siem Reap, Banteay Meanchey and Battambang. Many of these goods originate in Thailand. Most of the trade with Vietnam is either local or transshipped at the border, hence very little traffic to/from Vietnam was detected in the surveys. If traffic from Sihanoukville port is excluded, the volume of goods transported by road to Phnom Penh is the same order of magnitude as the volume from Phnom Penh. For most other provinces the volume of domestic exports is also the same order of magnitude as the domestic imports. The goods flows by road are thus quite well balanced, which helps explain the high load factors. There is almost no traffic al all through Phnom Penh, such as between Roads 4 and 5 or between Roads 1 and 5.

e. Trip purposes and types of commodities

The main reason for passenger trips is "personal business", accounting for more than half of all replies. Only some 10% of all passenger trips are duty trips, i.e. undertaken during paid working time.

1.3. The role of infrastructure in Cambodia's Economic Growth, Poverty Reduction and Trade Integration

The accessibility to the infrastructure by the Cambodian people remains the lowest in Asia (see Table 1-1).

Table 1-1. Innastructure Acce	ss mulcators n	I Sciected AS		nai populatioi	1)
Infrastructure	Cambodia	Indonesia	Myanmar	Viet Nam	Note
Electricity	10.0	80.0	5.0	60.0	Electricity: Access to electricity network; Water: access to
Water	34.0	78.0	80.0	73.0	improved water sources; Sanitation: access to improved
Sanitation	16.0	52.0	73.0	41.0	sanitation; Teledensity: telephone subscribers per thousand
Teledensity	38.0	127.0	8.0	88.0	population; Road density (population): road km/ 1,000
Road Density (population)	1.0	1.7	-	1.2	people; Road density (area): road km/ 1,000sq.km; where
Road Density (area)	70.0	203.0	-	287.0	data is not available

Table 1-1: Infrastructure Access Indicators in Selected ASEAN (% of total population)

Source: Estache and Goicoechea 2005.

With less accessibility to infrastructure compounded with least infrastructure development (see Table 1-2) thus created the inequality in infrastructure development, which further implicated the reduction of poverty level, income inequality and development gap.

Country	19	91	20	00	20	05	Note
Country	Index	Rank	Index	Rank	Index	Rank	Note
United	25.96	1	22.95	1	20.66	1	Index= Research and Information System for Developing Countries
States							Infrastructure Index (RII) where RIIit=RIS Infrastructure Index of
Japan	16.28	5	18.65	4	18.58	2	the i-th country (104 countries) in t-th time (namely, 1991, 2000,
Singapore	15.73	6	20.11	2	17.66	3	2005), W _{jt} =weight of the j-th aspect of infrastructure in t-th time,
Malaysia	5.10	37	8.65	27	9.21	29	and X _{jit} =value of the j-th aspect of infrastructure for the i-th country
Thailand	4.17	43	5.48	38	5.89	42	in the -th time point. Each of the infrastructure variables is normalized for the size of the economy so that it is not affected by
Viet Nam	0.91	92	1.85	75	3.27	61	the scale. The W_{it} are estimated with the help of principal
Indonesia	2.23	69	2.74	63	3.21	62	component analysis (PCA). The aspects of infrastructure covered in
Philippines	1.53	76	2.58	65	2.95	63	the construction of the composite index are transport infrastructure,
Lao PDR	0.55	99	1.19	84	0.87	92	ICT infrastructure, Energy infrastructure and Financial
Myanmar	0.97	90	0.79	91	0.76	95	Infrastructure. Detailed explanation is in Kumar and De (2008)
Cambodia	0.45	100	0.66	93	0.55	98	

Table 1-2: Ranking of ASEAN Countries According to the Level of Infrastructure Development

Source: ADB

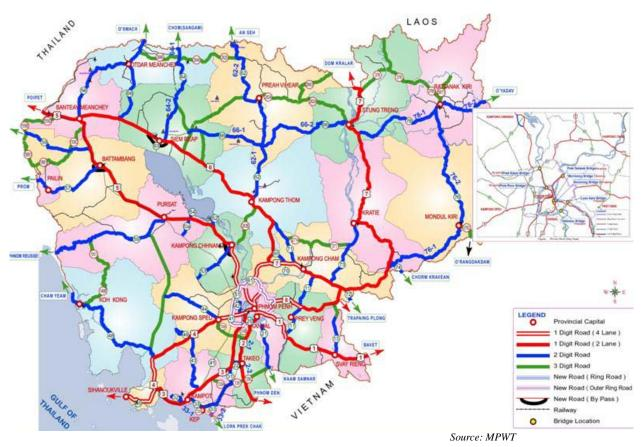
1.4. Present State of Roads in Cambodia

The road network in Cambodia is composed of arterial roads that are managed by the Ministry of Public Works and Transport (MPWT) and rural roads managed by the Ministry of Rural Development (MRD). Pavement and Bridge status are as below:

1			
Length (Percentage)	No. of Bridges (Percentage)	Bridge Length (Percentage)	Management Authority
2,117 km (4.7%)	589 (14.5%)	17,643 m (23.1%)	
3,146 km (7.0%)	698 (17.2%)	15,710 m (20.6%)	MPWT
6,441 km (14.4%)	904 (22.3%)	16,309 m (21.4%)	
33,005 km (73.8%)	1,869 (46.0%)	26,559 m (34.8%)	MRD
44,709 km (100%)	4,060 (100%)	76,221 m (100.0%)	
	Length (Percentage) 2,117 km (4.7%) 3,146 km (7.0%) 6,441 km (14.4%) 33,005 km (73.8%)	Length (Percentage)No. of Bridges (Percentage)2,117 km (4.7%)589 (14.5%)3,146 km (7.0%)698 (17.2%)6,441 km (14.4%)904 (22.3%)33,005 km (73.8%)1,869 (46.0%)	Length (Percentage)No. of Bridges (Percentage)Bridge Length (Percentage)2,117 km (4.7%)589 (14.5%)17,643 m (23.1%)3,146 km (7.0%)698 (17.2%)15,710 m (20.6%)6,441 km (14.4%)904 (22.3%)16,309 m (21.4%)33,005 km (73.8%)1,869 (46.0%)26,559 m (34.8%)

Note: MRD figures are as of September 2010; MPWT road figure as of 2009 and bridge figures is as of 2006

Source: MPWT and MRD



Overview on Transport Infrastructure Sectors in the Kingdom of Cambodia (March 2010, IRITWG)

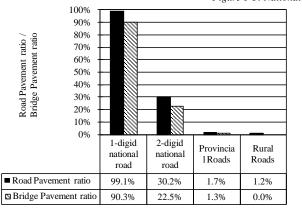


Figure 1-3: National Road Network in Cambodia

Note: The section under construction is assumed to be finished. Source: MPWT & MRD

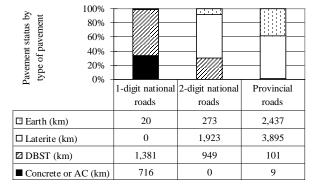
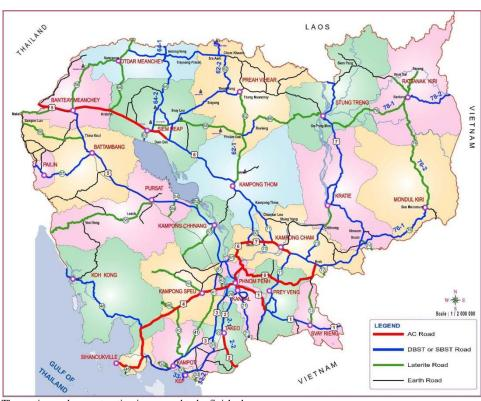


Figure 1-4: Road pavement ratio (as of 2009) and ratio of permanent bridges (as of 2004)

Source: MPWT

Figure 1-5: Pavement status by road classification (as of 2009)




Note: The section under construction is assumed to be finished

Figure 1-6: Pavement Status

Source: MPWT

Road widths: 99% of 1-digit national roads have at least two lanes, while only 52% of 2-digit national roads and 15% of provincial roads have two or more lanes.



 $\blacksquare w < 4.5m \boxtimes 4.5m \leqq w < 6.5m \square 6.5m \leqq w \leqq 9.0m \square w \geqq 9.0m$

1.5. International roads

A portion of national roads No. 1 and No. 5 make up a part of Asian Highway 1; national roads No. 4, 6 and 7 make up a part of Asian Highway 11; national roads No. 48, 3 and 33 make up a part of Asian Highway 123; and national roads No. 66 and 78 make up a part of the arterial highway of the Greater Mekong Sub-region (GMS).

Table 1-4: In	ternational roa	ads in Cambo	odia							
Name	of internation	al road		Length	International Road Classification					
GMS	Asian	ASEAN	ASEAN Transit Cities (km)	Primary	Class	Class	Class	Below		
roads	Highway	Highway		(KIII)	Fillialy	Ι	II	III	Class III	
Central			Poipet-Sisophon (NR5)	47.5			47.45			
Sub-	AH1	AH1	Sisophon - Phnom Penh (NR5)	360.0				360		
corridor			Phnom Penh - Bavet (NR1)	164.0			57	107		
			Sub-total Length (km)	571.5			104.45	467		
			Phnom Penh - Sihanouk Ville (NR4)	226.4			226.4			
Inter-	Inter- AH11 AI	AH11	Phnom Penh - Skun (NR6)	75.0			75			
Corridor	AIIII	Skun-Kampong Cham (NR7)	49.0			49				
		Kampong Cham - Trapengkreal (NR7)	411.8				411.83			
			Sub-total Length (km)	762.2			350.4	411.83		
C			Cham Yeam - Koh Kong (NR48)	13.0			13			
Southern Coastal			Koh Kong - Sre Ambel (NR48)	138.0				138		
Sub-	-	AH123	Sre Ambel - Viel Rinh (NR4)	42.0			42	0		
corridor		1	Viel Rinh - Kampot (NR3)	36.0				36		
contdoi			Kampot - Lork (NR33)	51.8				51.8		
			Sub-total Length (km)	280.8			55	225.8		
Northern			Siem Reap - Talaborivath (NR66)	305.2				38.8	266.38	
Sub-	-	-	Talaborivath - O Pongmoan (NR7)	19.0				19		
corridor			O Pongmoan - O Yadav border (NR78)	187.7			68.2		119.5	
	•	-	Sub-total Length (km)	511.9			68.2	57.8	385.9	
Grand total	length (km)		· · · ·	2,129.4			581.1	1,162.4	385.9	
								C	man MDWT	

Source: MPWT

Note: International road classifications are as follows (ASEAN STANDARD):

[Primary] Roads used exclusively by automobiles/AC or concrete pavement

[Class I] Highways with 4 or more lanes/AC or concrete pavement

[Class II] Roads with 2 or more lanes/AC or concrete pavement

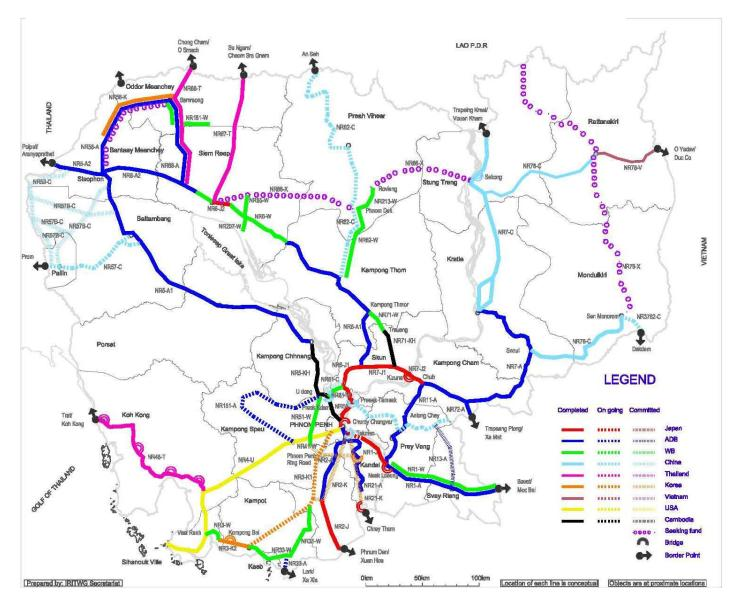
[Class III] Narrow 2-lane roads/DBST pavement

Figure 1-7: Road lengths according to road widths (as of 2009)

Table 1-5 illustrates the total population compared to the total road length and people living in rural area to the rural road length.

Table 1-5: Population by Road Density Road Network:

Road Network:			
	o 1-digit NR:	2,117	km
	o 2-digit NR:	3,146	km
	o Provincial Road:	6,441	km
	o National and Provincial Road (L	1): 11,704	km
	o Rural Road (L2):	33,005	km
	o Total Road length (L=L1+L2):	44,709	km
Land areas (S)		181,035	sq.km
Population in 20	009 (Population in 2008 x 1.54%)		
	o Total population (P=P1 + P2):	13,595,089	Person
	o Rural population (P1):	10,944,045	Person
	o Urban population (P2):	2,651,044	Person
	o PxS	2,461,186,947,977	Person.sq.km
	o (PxS)^0.5	1,568,817	Person.sq.km
Road density an	d Road density index		
Road Density, F	RD = L/S (km/sq.km)		
	o All roads:	0.247	km/sq.m
	o National & Provincial roads:	0.065	km/sq.m
	o Rural roads:	0.182	km/sq.m
Road Density Ir	ndex, RDI=L/(PxS)^0.5		
Roud Density II	o All road:	0.028	km/(person.sq.km)
	o National & Provincial roads:	0.007	km/(person.sq.km)
	o Rural roads:	0.021	km/(person.sq.km)
	o Rufui Ioado.	0.021	Kin (person.sq.Kin)
Total population	n/Total road length	304.079	Person/km
1 1	n/Rural road length	331.587	Person/km
1 1	5	Source: World Bank (Update	d by MPWT)
		· •	



Overview on Transport Infrastructure Sectors in the Kingdom of Cambodia (March 2010, IRITWG)

Source: MPWT

Figure 1-8: Road and Bridge in Cambodia

Overview on Transport Infr	astructure Sectors in the	Kingdom of Can	nbodia (March 2010, IRII	TWG)
Major Road Imp	rovement Projects in Cam	bodia		

		Cost	length	or Road Improvement Projects in Cambod		ear		
No.	Org.	(Mill\$)	(km)	Section	Start	End	Fund	Status
	Japan	80.00	56.0	Phnom Penh - Neak Loeung	2005	-	Grant	AC (2010: Korki to Neak Loeung)
1	ADB	50.00	107.0	Neak Loeung - Bavet	1999	2004	Loan	DBST
	WB	3.00	107.0	Neak Loeung - Bavet	2009	2013	Loan	Road Maintenance (Upgrading)
	ADB	-	63.0	Kbal Thnal - Takeo	2001		Loan	DBST
2	Korea	-	63.0	Kbal Thnal - Takeo	-	-	-	-
2	Korea	-	-	Takeo - Ang Tasaom (NR3)	-	-	-	DBST
	Japan	12.50	51.7	Takeo - Phnum Den	2003	2007	Grant	AC
2	Korea	36.90	137.5	Chom Chao - Kampot	2008	2010	Loan	DBST
3	Korea	17.05	32.7	Kampot - Trapang Ropaou	2004	2008	Loan	DBST
	WB USA	47.60 50.50	32.5 217.0	Trapang Ropaou - Veal Renh Chaom Chao - Sihanouk Ville	1999	2006 1996	Loan	DBST AC
4	AZ	50.50	217.0	Chaom Chao - Sihanouk Ville	2001	2035	ОТ	AC Operate transfer (periodic maintenance)
	Cambodia		91.0	Phnom Penh - Kampong Chhnang		2003	Treasury	DBST
5	ADB	>1	85.0	PK:6+00 - Kampong Chhnang	2010	2011	Loan	Maintenance
5	ADB	68.00	261.0	Kampong Chhnang - Sisophon	2000	2004	Loan	DBST
	ADB	77.50	48.0	Sisophon - Poipet	2006	2008	Loan	AC
	Japan	28.00	44.0	Phnom Penh - Chealea	1993	1995	Grant	AC (deteriorated condition)
6	Japan			Chealea - Cheung Prey	1996	1999	Grant	AC (deteriorated condition)
6	ADB		112.0	Cheung Prey -	2000	2004	Loan	
	WB	16.10	73.0	Kampong Thom - Ro Lous	1999	2006	Loan	DBST
	Japan	12.00	15.0	Siem Reap - Bakong temple	2000	2001	Grant	AC
	ADB		100.0	Sisophon - Siem Reap	2006	2008	Loan	AC
	Japan Japan	19.00		Cheung Rey - Kompong Cham Kompong Cham - Chob	1996 2001	1999 2003	Grant Grant	AC AC
7	ADB	19.00	205.0	Chob - Kratie	2001	2003	Loan	DBST
	China	62.80	192.8	Kratie - Trapeang Kriel	2000	2004	Loan	DBST
	China	71.50	109.0	Preak Ta Mak - Anlong Chrey	2007	2010	Loan	AC
8	China		14.8	Anlong Chrey - Krek	-	-	Loan	-
	China	14.80	14.6	Krek - Moeun Chey	-	-	Loan	-
	ADB	-	90.4		2001	2004	Loan	DBST
11	Korea			Bridges				Combined with NR21
13	ADB	-	-	Svay Rieng - Anlong Chey	-	-	-	-
	ADB	-	77.5		2002	2004	Loan	DBST
21	VN		0.4	Chhrey Thom			Loan	Bridge (50%-50% share with RGC)
	Korea	57.00	25.0		2010			(Including bridge at NR11)
31	WB	12.90	51.7		2003	2005	Loan	DBST
	WB		39.8	Takeo - Kampong Trach - Kampot	2002	2005	Loan	
33	ADB	13.00	17.0	Kompong Trach - Lork (Vietnam border)	2007	2010	Loan	DBST
41	WB			National Road 4 - Prek Thnout River	-	-	Loan	DBST
44 + 151	ADB	-	124.0	Kg. Speu town - Oral - U dong	-	-	Loan	DBST
48	Thai	21.69	151.3	Koh Kong - Sre Ambel	2004	2007	Loan	DBST
	Thai	7.20	1.6		0005	000-	Grant	4 Bridges
51	WB Seeking	5.80	38.9 115.0	Udong - Thnal Torteng Sisophon - Samrong	- 2003	- 2006	Loan -	DBST Road only not
56	Korea	29.90	84.0	29km from Sisophon to Samrong	-	2009	-	structure Road improvement
56-68	ADB	12.50	185.0	Sisophon - Smarong - Kralanh	2005	2007	Loan	Structure only
57	China	41.80	103.0	Batambang - Thai Border	2008	2011	Loan	DBST
57B	Private	34.00	163.0	Tmor Kol - Bovel - Sampov Luun	-	-	BOT	-
JID	China	\$ 176.40	90.0	Tmor Kol - Bovel - Sampov Luun	-	-	Loan	-
59	China	72.90	144.3	National Road 59 (Koun Damrey - Malay - Sampov Luun)	2010	-	Loan	AC
5x	Private	5.50	13.0	National Road 5 - Thai border (through Chay Chay investment)	2004	-	-	DBST (not yet started)
<i>c</i> 1	WB		16.0	Thnal Keng - Prek Kdam	2002	2005	Loan	Maintenance
61	China	9.80	16.0	Thnal Keng - Prek Kdam	-	-	Loan	AC (not yet started)
	WB	-	-	K.P. Thum - Provincial border	2005	-	Loan	Laterite (Not compelet)
62	Seeking	-	-	Provincial border - Meanchey	-	-	-	-
		57.00	157.0	Meanchey - Preah Vihear	2008	2011	Loan	DBST
	China	57.80	137.0	Weahchey - Flean vinear	2008	2011	LUan	DDST

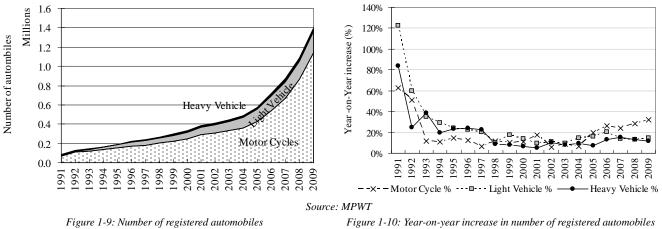
						0		
65	WB	-	-	Dam Dek -	2005	-	Loan	DBST
	WB	1.40	18.5	Phnom Dek - Rovieng	2004	2006	Loan	DBST
66	WB	3.20	18	Rovieng - River Stung Sen			Loan	DBST (not yet started)
67	Thai	3.06	18.0	Choam Sa Ngam - Anlong Veng	2006	2007	Grant	DBST
0/	Thai	32.50	131.0	Anlong Veng - Siem Reap 2		2009	Loan	DBST
68	Thai	35.00	113.0	O Smach - Kralagn	2007	2009	Loan	DBST
	Cambodia	-	-	Chomkarleu - Kampong Cham	-	-	-	-
71	WB	1.50	15.5	Traueng (NR7) - Kampong Thmar (NR6)	2004	2006	Loan	DBST
72	ADB		14.0		2007	2009	Loan	
76	China	51.90	127.0	Snoul - Sen Monorom	2007	2010	Loan	DBST
78	VN	25.80	70.0	Bang Lung - O Yadav	2007	2008	Loan	AC
/8	China	73.30	123.1	O Pong Moan - Bang Lung	-	-	Loan	DBST
78x	Private	6.00	36.0	Ban Lung - Bou Sra (waterfall)	2008	-	-	DBST (not yet started)
181	WB	2.00	28	Samraong - Chong Kal	2004	2006	Loan	DBST
207	WB	1.00	1	Sautr Nikom - Beong Tonle Sap	2004	2006	Loan	DBST
210	Private	21.50	-	Siem Reap - Koh Ke	2003	-	BOT	DBST
Prek Phnov	Private	42.00	8.17	Phnom Penh (Prek Phnov) - NR6A		2010	BOT	DBST (Including bridge cost)

Overview on Transport Infrastructure Sectors in the Kingdom of Cambodia (March 2010, IRITWG)

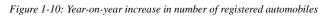
Name of Bridge	Donor	Cost	length	Location	Ye	Fund	
Name of Bridge	Donor	(Mill\$)	(km)	Location	Start	End	runa
Kizuna	Japan	\$60.00	1.3	Kompong Cham, NR7	1996	2001	Grant
Churoy Changvar	Japan	\$27.00	-	Phnom Penh, NR6A	1992	1993	Grant
Neak Loeung	Japan	\$134.00	2.2	Kandal, Svay Rieng, NR1	2011	2015	Grant
Preaek Ta Meak	China	\$43.50	1.1	Prey Veng, NR8 & NR6A	2007	2011	Loan
Preaek Kdam	China	\$28.90	1.0	Phnom Penh, NR5 & NR61	2007	2011	Loan
Kompong Bai	Korea		0.3	Kampot, as a part of NR3	2005	2007	Loan
Se Kong	China		-	Stoeng Treng, as a part of NR7	2005	2008	Loan
Koh Kong	Private	\$7.00		Koh Kong, NR48	2001		BOT
Stung Meanchey	Private	\$5.00		Phnom Penh - Chaom Chao	1999		BOT
New 2nd Churoy Changvar	Private	\$89.87		Phnom Penh - NR6A	-	-	BOT
Prek Phnov	Private	\$42.00	1.543	Phnom Penh - NR6A	-	2010	BOT
Tek Thla	-	-	-	Phnom Penh (along NR3)	2009	2010	-

1.6. Present State of Road Traffic

The number of registered automobiles has been increasing at a rate of about 19% each year, and has reached almost 1,400,000 automobiles in 2009 (accounted about 82% of all registered automobiles).







1.7. Road Maintenance

The routine maintenance budget for 2009 was 35% increase from the previous year, in contrast periodic maintenance budget for 2009 was 11% decreased. In general, road maintenance budget for 2009 was 13% higher compare to the budget in 2008.

Overview on Transport Infrastructure Sectors in the Kingdom of Cambodia (March 2010, IRITWG)

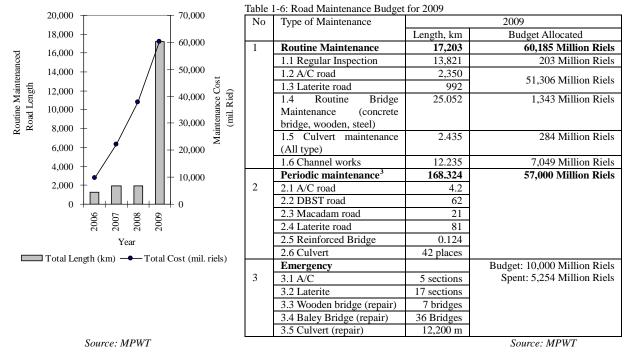


Figure 1-11: Trends in routine maintenance programs

In 2010, maintenance budget will be increased from 136.5 Bill Riels in 2009 to 150 Bill. Riels (10% increased). This budget will be allocated for the maintenance of the following structures:

Table 1-7: Road maintenance budget for 2010			
Description	Length	Cost	Remark
1. Routine Maintenance		74,570 Million Riels	
1.1 National and provincial road (A/C)	2,6824 km	32,737 Million Riels	One or two digits
1.2 National and provincial road (Laterite)	1,211 km	24,866 Million Riels	One or two digits (excluding National Road 68)
1.3 Traffic inspection		304 Million Riels	
1.4 Culvert construction at key infrastructure	24.325 km	16,663 Million Riels	
2. Periodic Maintenance	35 projects	63,000 Million Riels	 MPWT and Ministry of Economy and Finance agreed that from year 2011: Provide high priority on periodic maintenance on existing structure Provide Very low priority on a) road-width expansion, b) upgrade from laterite to A/C
3. Emergency maintenance		12,000 Million Riels	
	Total	150,000 Million Riels	Exchange rate 1USD=4,200 Riels (as of March 2010)

Source: MPWT

1.8. Road Safety

While the number of all type of automobiles is increasing, the number of road accidents is also increasing. In average, per day in 2009, there were 34.4 accident cases, out of which 4.7 persons were killed and 54.3 injured. In comparison, there were 12.3 and 12.6 fatalities per 10,000 registered automobiles and 100,000 populations (far above the road accident target set by ASEAN)⁵, respectively.

^{3 33} projects had been planned for 2009. By 16th Dec. 2009, 90% of them had been achieved.

^{4 332} km longer than those in 2009.

⁵ Road accident target in ASEAN by 2010 is 07 fatalities per 10,000 vehicles.

Table 1-8: Causes of traffic accident in 2009 Human

Error

94.94%

0.92%

0.81%

Human Error

Environment

All 3 factors

Road

Vehicle

Road

0.92%

1.07%

0.02%

Environment

0.34%

Vehicle

0.81%

0.02%

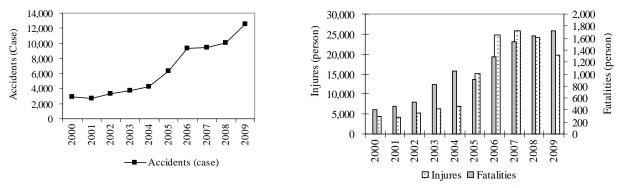
2.29%

A11

Source: HIB, MPWT

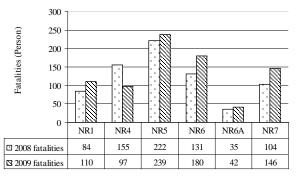
factors

0.34%



Source: Cambodia Road Traffic Accident and Victim Information System Semester Report 2009⁶ Figure 1-12: Trends in traffic accidents (case) in Cambodia Figure 1-13: Trends in traffic injuries & fatalities in Cambodia

Asian Highways: 47% of fatalities occurred along the ASEAN highway network in 2009. Compared to 2008, the number of fatalities increased almost on all road networks except NR4 (from 155 fatalities to 97 fatalities). The highest fatality rate was observed on national road number 5 (239 fatalities in 2009). More than 90% of the accidents were caused by human errors (see Table 1-8).



Source: Cambodia Road Traffic Accident and Victim Information System Monthly Report 2008 & 2009 Figure 1-14: Fatalities in Asian Highway in 2008 & 2009

Important noticed factors observed in traffic accident (and need to be improved):

- 1. Land traffic implementing officers do not permanent implement their jobs
- 2. Road user do not wear helmet 100%
- 3. Over speed limit is still the main problem
- Some vehicles do not register correctly, use fake number tag, fake document, and do not have registration 4. document that issued by vehicle number tag company (article 91)
- 5. Vehicles without number tag and ID card or other permission documents always detour their trip from police officers that some time cause accidence (article 79 of traffic law).
- 6. There are overlapping motorcycle registration in Phnom Penh and provinces.
- 7. Sometime overload is also a cause of accident
- 8. Modified vehicle can also cause accidence and damages road infrastructure
- 9. Some vehicle did not have technical check and use fake document, which further abet the management problem

Corrective action taken by the Royal Government of Cambodia through national committee for land traffic safety:

1) Tactical approach

- Traffic safety education via advertisement (supported by ADB, AUSAID, and WHO) 1.
- 2. Establishment of helmet standard in Cambodia
- Prepared traffic accidence victims information system 3.
- 4. Strengthen vehicle registration and technical check
- 5. Train drivers
- 6. Try to respond to the emergency aid
- 7. Manage and coordinate land traffic safety
- Celebrate land traffic safety's week every early April every year 8.

⁶ This figure is obtained from yearly report, which is subjected to increase upon the publication of 2009 yearly report.

2) Strategic approach

With cooperation of ADB, Ministry of interior and the Ministry of Public Works and Transport had proposed 15 action plans, which had been approved by Prime Minister:

- 1. Creation National Road Safety Committee.
- 2. Road Accident Data Systems.
- 3. Road Safety Funding.
- 4. Road Safety Audit and Hazardous Locations.
- 5. Road Environment and Road Design.
- 6. Road Safety Education for Children.
- 7. Traffic Law and Regulations.

- 8. Law Enforcement.
- 9. Technical Inspection.
- 10. Drivers Training.
- 11. Emergency Assistance to Traffic Victims.
- 12. Road Safety Public Campaigns.
- 13. Partnerships with Private and NGOs.
- 14. Road Accident Costing Evaluation.
- 15. Road Safety Research Institution.

3) National Target

It is estimated that unless additional actions are taken, the number of fatalities in Cambodia will increase every year up to 3,200 by 2020⁷. Therefore, the Royal Government of Cambodia has committed to reducing the number of road fatalities in 2020 by 30% (or reducing to 2,240 fatalities) (Figure 1-15).

- National Target 1: To reduce number of fatality by 30% by 2020;
- National Target 2: To reduce fatality rate (against 10,000 registered vehicles) by 30% by 2020.

When this target is achieved, it will result in 4,700 lives saved over 10 years.

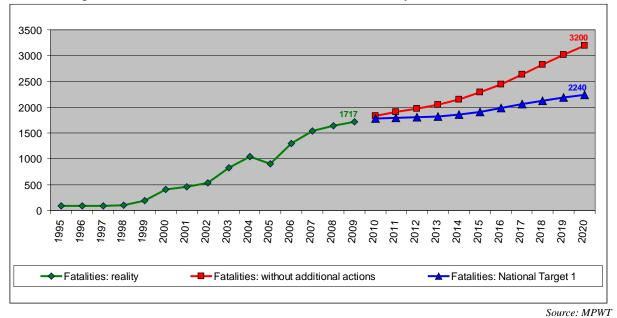


Figure 1-15: Estimated number of fatalities in Cambodia 2010-2020

To achieve the above plan, a total of \$108.738 Million is required:

Table 1-9: Budget required to achieve the plan (x\$1,000)

Action Year	2011	2012	2013	2014	2015	2016	2017	2018	2019	2020	Total
Action Plan 1: Road Safety											
Management	316	764	332	354	332	430	452	430	430	452	4,292
Action Plan 2: Infrastructure	1,125	1,125	1,205	1,125	1,085	1,165	1,085	1,085	1,165	1,085	11,250
Action Plan 3: Safe Vehicles	820	820	520	520	520	445	445	450	450	450	5,440
Action Plan 4: Safe road user											
behaviour	1,240	1,750	2,140	2,080	2,583	2,583	2,583	2,583	2,583	2,583	22,708
Action Plan 5: Post Crash Care	1,630	1,440	1,440	1,540	1,723	1,903	1,903	1,903	1,903	1,903	17,288
Action Plan 6: Traffic Law											
Legislation and Enforcement	3,640	3,310	3,310	3,640	4,335	4,335	4,775	4,335	4,335	4,775	40,790
Action Plan 7: Driver's Licensing	332	362	332	332	372	440	440	440	440	3,480	6,970
Total Budget	9,103	9,571	9,279	9,591	10,950	11,301	11,683	11,226	11,306	14,728	108,738

Source: MPWT

⁷ Number of vehicles is estimated to be increased by 4 Millions in 2020 (compared to 2009)

1.9. Overload transport

A major factor to destroy road condition had been observed to be caused by overload transport. To tackle this problem, 3 levels of management had been established:

- Level 1: Leading committee of overload control
- o Level 2: Permanent coordinating committee whose role and responsibilities are:
 - Organize general controller at 7 weigh station and increase works shift
 - Train and build the officers capacity
 - Seeking supporting fund from development partner and national fund package
 - Prepare implementing plan to manage overload control

The task to manage overload control faces many difficulties:

- Lack of weigh station in on all National Road and provinces
- Lack of budget to enforce truck not to put off their goods before arriving at the weigh station
- Lack of mobility to travel from one place to monitor at another place
- Having limited cooperation from authority
- Having poor cooperation from truck driver
- In rainy season, cannot enforce the truck to stop and weight.
- Level 3: Weigh station unit to be established and the structure is installed at key strategic locations through the Kingdom of Cambodia (see Figure 1-15). The location of weight station are:

Table 1-10: Locations of weight station in Cambodia

Item NR		Location name (Province)	PK	Existing	Proposal
nem			(approx)	LAIsting	Tioposai
1	1	Kien Svay (Kandal)	025+000		\checkmark
2	1	Takouk-Lovea (Prey Veng)	076+900		\checkmark
3	1	Bavet (Svay Rieng)	194+100	\checkmark	
4	2	Thnal Dei Krohom (Kandal)	020+300		~
5	2	Roka Knong (Takeo)	074+300		✓
6	3	Sre Ronoug (Takeo)	080+000		✓
7	3	Trapaing Ropeou (Kampot)	179+000		✓
8	5	Lung Vek (Kampong Chhnang)	048+000	\checkmark	
9	5	Kleang Moeung (Pursat)	191+800	\checkmark	
10	5	Anlung Vil (Battambang)	282+000		✓
11	5	Koun Domrei (B. Meanchey)	389+000	\checkmark	
12	6	Pourk (Siem Reap)	331+840	\checkmark	
13	6	Svay Kal (Kampong Thom)	147+000		✓
14	6	Thal Keng (Kampong Cham)	046+300	\checkmark	
15	7	Thnal Totung (Kampong Cham)	137+000	\checkmark	✓
17	21	Chhung Leap (kandal)	031+000		✓
Total		17 Locations		07	10
		•	•		Source: MPW

LOCATION MAP OF WEIGH STATIONS

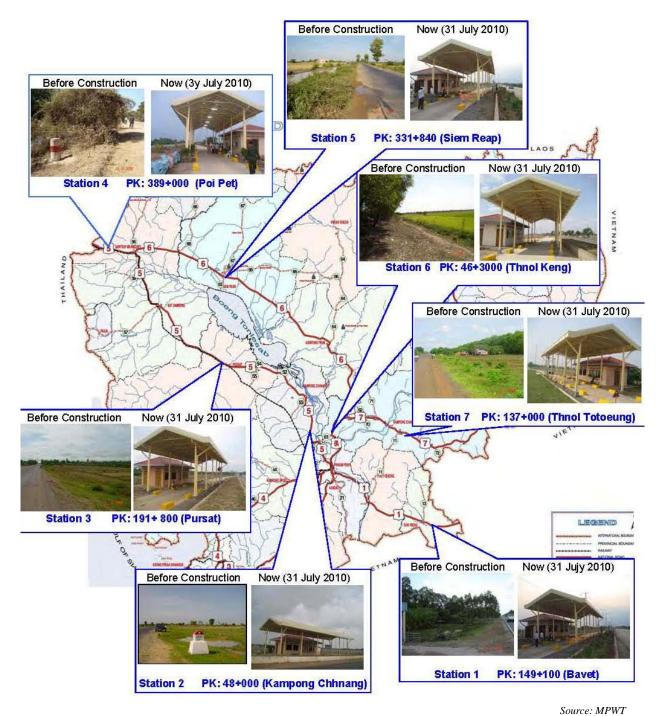


Figure 1-16: Location maps of weight stations

1.10. Future Road Development

To further strengthen the flow of the traffic and improve the economic development, the Royal Government of Cambodia has adopted 6 keys strategies dealing with road sector:

- Strategy I: Strengthen and improve the multi growth poles⁸ development
 - Completed projects:
 - Enlarge NR 6 to 4 lanes: Phnom Penh-Th'Nal Kaeng
 - Enlarge NR 5 to 4 lanes: Phnom Penh-Prek Phnau
 - Enlarge NR 4 to 4 lanes: Phnom Penh-Sihanouk Ville

⁸ Multi-growth poles development areas are: Phnom Penh, Sihanouk Ville, Svay Rieng, Kampong Cham, Stung Trenh, Ratanakiri, Siem Reap, Poi Pet and Battambang provinces.

- Future projects:
 - Upgrade road and try to enlarge them to 4 lanes to connect to potential development poles
 - Improve the road network in development pole
 - Detouring road and sky bridge to solve traffic congestion at development poles
 - Construct express way Phnom Penh-Sihanouk Ville
 - Construct high way Phnom Penh-Chrey Thom
 - Construct express way Phnom Penh-Siem Reap-Poi Pet
- Detouring roads and ring roads at important cities:
 - Construct detouring road, Siem Reap
 - Construct detouring road, Battambang
 - Construct ring road of Phnom Penh
 - Construct detouring road, Kampong Chhnang
- Strategy II: Strengthen and improve road network to serve important social economic development region
 - Enlarge NR 4 and NR 1 to 4 lanes
 - Construct second Neak Loeung Bridge
 - Prepare plan and develop road network connecting to NR 4 and NR 1
 - Improve quality and traffic safety of economic development corridor road
- Strategy III: Push the development of tourism
 - Enhance road in tourism region in order to offer convenient, good environment, create opportunity to public
 - Establish administrative office at international gates to offer tourists convenient, enhance the connecting road
 - · Construct convenient airport, upgrade and enhance the connecting road
 - Construct tourist port, upgrade and enhance the connecting road
 - Construct sewage treatment station

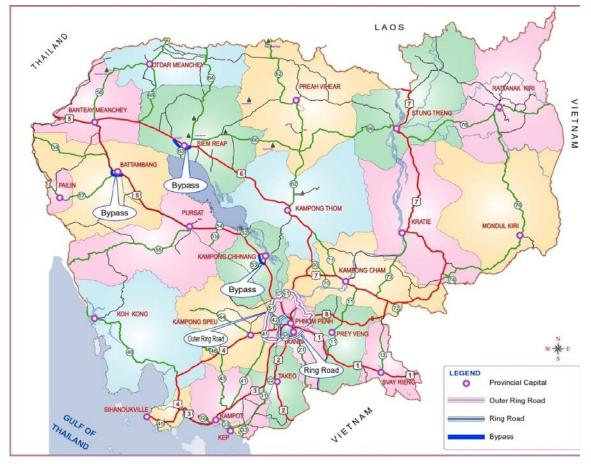


Figure 1-17: Bypass and Ring Road Development

Source: MPWT

- o Strategy IV: National and regional integration
 - Construct and upgrade national road 1 and 2 digit
 - Construct and upgrade provincial road 3 digit (inter-provincial road) and in province road
 - Construct and upgrade district road
 - Construct and upgrade rural road
- o Strategy V: Develop international corridor
 - Develop international corridor (1) GMS International Highway
 - Strengthen the function of national road 1 digit and enhance national road 2 digits that defined to be GMS highway
 - Construct nation-wide road connecting to all international gates:
 - i. Vietnam: NR33, NR2, NR21, NR1, NR8, NR72, NR74, NR3762 and NR78
 - ii. Lao P.D.R: NR7
 - iii. Thailand: NR62, NR64, NR66, NR5, NR59, NR57, NR55 and NR58
 - iv. Others: NR4 (through Sihanouk Ville seaport)
- Strategy VI: Praise the development of social economy at rural and along border in order to reduce poverty
 - Strengthen national road 2 digits, provincial road 3 digits, road in province, district road connecting to rural area and road along border that have high agriculture, industry, and tourism potential
 - Construct road at triangle development (Cambodia, Lao P.D.R, Vietnam)
 - Construct road at emerald triangle development (Cambodia, Lao P.D.R, Thai)

2. RAILWAY

2.1. Background

French Colonial Government in Cambodia built the first railway of 1 meter gauge linking Phnom Penh to Poi Pet (through Kampong Chhnang, Pursat, Battambang and Sisophon) on the Thai border in 1930s. This line is running across Cambodia's greatest rice producing province – Battambang. The Phnom Penh Railway Station inaugurated in 1932 whereas the connection with Thailand Railway was made in 1942, whose service later interrupted in late 1940s due to political and security reasons¹.

In 1960s in order to reduce the reliance on ports in then Australia², South Vietnam (Saigon) and Thailand (Khlong Toei), Cambodia, with support from France, West Germany and People's Republic of China, began to construct second 1 meter gauge railway line linking capital Phnom Penh to Sihanouk Ville port.

Rail service ceased during the civil war in 1970s and it started to provide limited service from 1980s despite limited funding, scare resource, poor structure and security threat from the Khmer Rouge and other armed group. In compound with poor rail infrastructure and the improvement of road, bridge and the improvement of security (civil war ended in 1998), there was a decline of rail usage by the public particularly passenger service. It was declined over the year and regular service ended in 2009. Derailment of train in operation was not infrequent. Without adequate fund to maintain track, even though the new diesel-electric locomotive imported from China could not run due to dilapidated condition of the tracks.

To improve rail service in Cambodia, the government had awarded a contract to Toll Holdings to manage the rail service once the reconstruction of the tracks is completed. Both North and Southern line (links to Poi Pet and Sihanouk Ville respectively) will be re-opened in 2013.

2.2. Railway infrastructure

Railway in Cambodia consists of Northern, Southern and others lines:

1) Northern line

As built, the track on the Northern Line was laid with 30 kg/m rails on steel sleepers, and except where damage repairs have been carried out, the original track remains. The line has never been renewed and is designed for an axle load limit of only 10 tons. Most of the track is 60 years old or more, with the last 56 - at the western end being some 50 years old. There are 167 bridges on the line, of which 46 have suffered mine or other war damage, and received temporary repairs. The speeds are restricted to 5-10 km/h at 30 bridge sites.

2) Southern line

The Southern Line was built with 43 kg/m rails on untreated wooden sleepers. Due to only light traffic on the line since it was built, and the weight of the rails, the rails themselves are in very good condition. There are 94 bridges, of which 15 are badly damaged. These have received temporary repairs. The line was built to accommodate axle loads up to 20 tons, but in present conditions a limit of 15 tons is practical.

3) Other lines and facilities

There is a 6 km branch line from Phnom Penh, close to the station, to a port on the River Sap. It was intended for river-rail transshipment but this function had ceased. The branch line' is still used by occasional freight trains that serve the oil terminal at Km 4.5 and the warehouses by the river at Km 6.

4) Stations

Stations are classified into three main types:

- 14 gares (main: stations), equipped with passing loops for the crossing of trains, and with sidings and/or other facilities for the handling of goods;
- o 19 stations, with facilities for goods but no longer used for the crossing of trains;
- 3 halts, four of which are staffed. The halts are for passengers and luggage only.

¹ Thailand had been viewed to support anti-government movement: the Khmer Issarak

² Australia provided four 3rd class passenger carriages under Colombo plan.

2.3. Legal framework of railway management

The Establishment of Railway Department: Royal Government of Cambodia (RGC) issued sub-decree No. 163 dated 01st October 2009 to establish Railway Department. This department will be under the supervision and management of the Ministry of Public Works and Transport.

The Privatization of Railway: The 30-year concession to manage and upgrade Royal Cambodian Railways (RCR) has been awarded to the joint venture Toll Holdings, Australia (55 percent share) and the Royal Group (45 percent share). Revenues will be shared between the government and Toll when the railway becomes profitable. Toll will be responsible for upgrading and extending the network.

Item	Northern Line (NL)	Southern Line (SL)
Length (km)	336km (to Sisophon) plus 48 missing links	264km
Section	Phnom Penh – Kampong Chhnang - Pursat - Battambang – Sisophon - Poipet	Takeo – Kampot – Sihanouk Ville
Station (number)	49 (Current Operation 7)	27 (Current operation 7)
Construction Year	1929 - 1942	1960 - 1969
		Source: MPWT

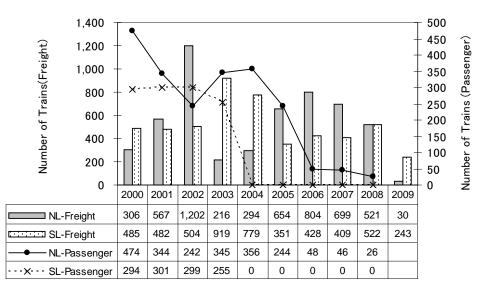
Table 2-1: Situation	of Railway	Facilities
----------------------	------------	------------

2.4. Present State of Railway Use

Locomotive and Rolling stocks:

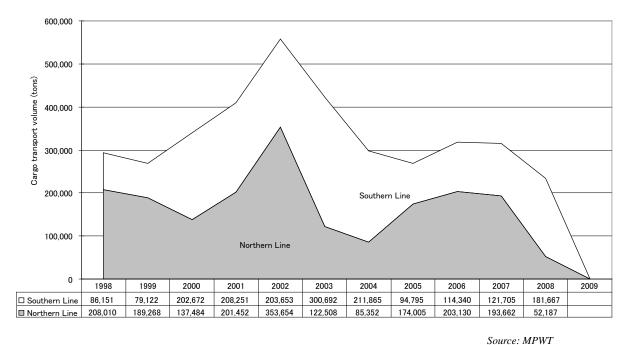
- Locomotives: 22 sets (8 are operating)
- o Wagons: 248 sets

Train Service: Train service has begun to decrease in 2002. Northern and Southern Lines passenger service ceased operation in June 2008 and in 2009, averages of 0.4 freight trains per day were operated on both the Northern Line (NL) and the Southern Line (SL).



Source: MPWT

Figure 2-1: Number of trains operated in a year The volume of rail cargo transport began to decrease after reaching 557,000 tons in 2002. The NL mainly carries cement, while the SL carries both cement and petroleum products.



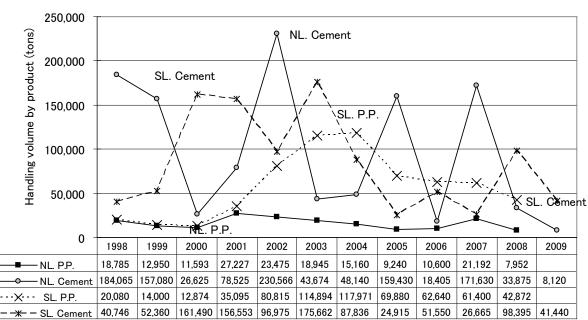
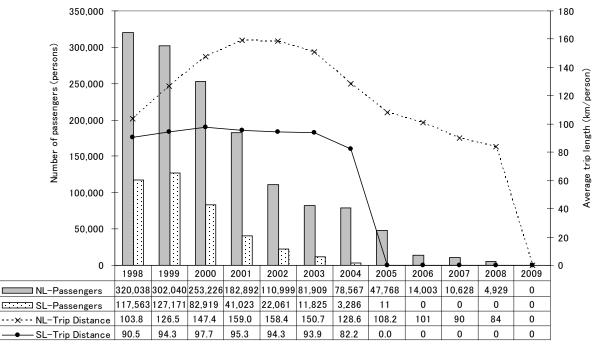


Figure 2-2: Trends in rail cargo transport volume

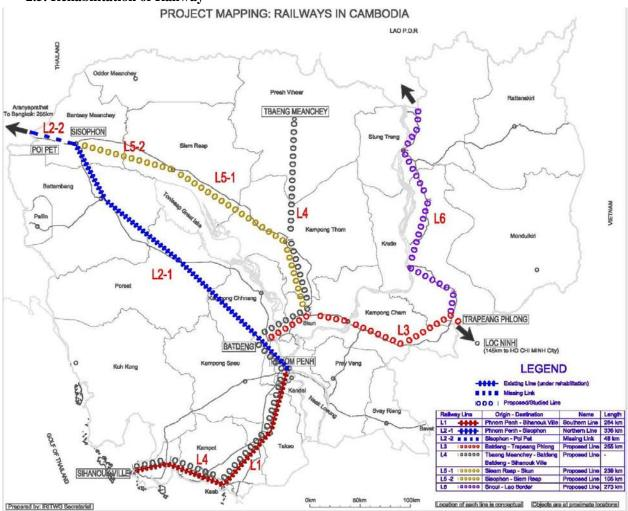
Source: MPWT

The number of railway passengers has drastically decreased after 2000. The Southern Line has even terminated the operation of passenger trains in 2004. On the Northern Line, the number of round-trip services has been reduced from once a day to once a week, due to the decrease in the number of passengers. Today, a train composed of both cargo and passenger cars operate between Phnom Penh and Battambang.

Figure 2-3: Trends in transport volume by product



Source: MPWT Figure 2-4: Trends in the number of railway passengers and the average length of their trips



2.5. Rehabilitation of Railway

Source: MPWT

Cambodia railway network is part of the Trans-Asia Rail Link, which also known as Singapore-Kunming Rail Link (SKRL), that run through countries such as Singapore, Malaysia, Thailand, Cambodia, Vietnam, Lao P.D.R and Myanmar before ending at Kunming in China. The link will be completed in 2015. To link with this network, Cambodia has to rehabilitated the existing railway system, fix the missing link and construct the newly proposed line from Batdeng to Loc Ninh, Vietnam.

The rehabilitation works, carried out by TSO, are separated into 3 packages:

- Missing link from Sisophon Poi Pet (48 km): Reconstruction of the link to the border with Thailand, including earthwork, ballasting, track laying, station, and repairs to bridges and culverts (to be completed by end of 2012). The rail track will be donated by Malaysia and the construction work will be funded by ADB. Once the work is completed, it enable the movement of train from Singapore to Phnom Penh.
- Northern Line from Phnom Penh Sisophon (336km): Rehabilitation and partial upgrade of the northern line, including embankment repairs, ballasting, providing, missing fittings, and replacement of track to improve the riding quality for a minimum operational speed of 50km/hour (to be completed by end of 2012).
- Southern Line from Phnom Penh Sihanouk Ville (264km): Rehabilitation of Southern line, including repairs to embankments, renewal of track with concrete sleepers, rehabilitation of bridges and culverts (to be completed by end of 2012).
- For the 225-kilometer missing link between Phnom Penh and Loc Ninh, a border town between Cambodia and Vietnam, feasibility study on the missing link, funded and conducted by China, has been completed.

2.6. Future Development Plan

The Royal Government of Cambodia is also considering a supplementary financing arrangement with the ADB and a Grant from AusAID, which will provide funding for new station construction in Samrong (9km from Phnom Penh) and additional upgrading of the railway including branch line to Green Trade Warehouse (6km from Phnom Penh) and Northern line. According to the plan, the rehabilitation work will be completed in 2013:

- Updating and implementation of the resettlement plan for Samrong (to be completed in mid 2010)
- o Design and construction of new freight facility in Samrong (to be completed in March 2013)
- Design and construction of the new spur lines to freight terminals in Phnom Penh (to be completed in March 2013).

Another railways line had also been envisioned:

- Tbaeng Meanchey (Preah Vihear) to Sihanouk Ville (through Kampong Thom, Skun, Batdeung and Phnom Penh). The primary purpose of this road is to export mine particularly iron ore from mineral rich province of Preah Vihear to the world through Sihanouk Ville port.
- o Sisophon to Siem Reap. The total length of this line is 105km
- Siem Reap to Skun through Kampong Thom. The total length of this line is 239km
- Snuol to Lao P.D.R border through Kratie and Thalaborivat (Stung Treng) provinces. The total length of this line is 273km

3. Maritime and Ports

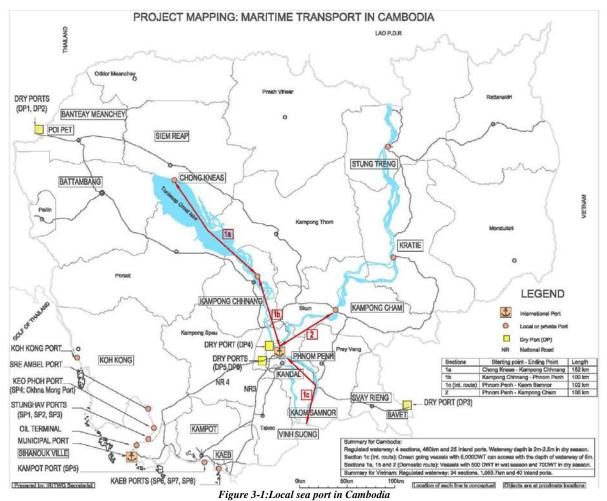
3.1. Background

During the period of the French Protectorate and earlier Cambodia, there was no deep water port to facilitate international trade. The small port on the river at Phnom Penh was only able to handle ships of up to 3,000 tons in the dry season and 4,000 tons in the wet season. Kampot was Cambodia's only ocean port and deep-water access was impossible due to the need to navigate the Tuk Chhou River to access the port. The French colonial administration preferred to use Saigon (Ho Chi Minh) for international trade and thus Cambodia's access to the ocean was via the Mekong and necessitated passage through Vietnamese territory. Independence from France for both Vietnam and Cambodia in 1953 highlighted the need for Cambodia's own deep-water port.

A number of sites were initially considered for the new facility including – Kampot, the small outpost at Ream and Sre Ambel. However, the deep waters off a rocky promontory near Koh Pos in Kampong Som Bay were finally chosen as the site for Cambodia's first ocean port. Construction began in 1955 with \$12 million in funding from the French government and was completed in late 1959. The port was inaugurated in April 1960 by Louis Jacquinot, the French Minister of State.

3.2. Present State of Ports

Among the ports in Cambodia, only Sihanouk Ville Port and Phnom Penh Port handle international container goes. Other ports besides the two autonomous ports are extremely small sea or river ports, such as Koh Kong port, Sre Ambel Port and Kampot Port, with the exclusion of the petroleum jetty in Sihanouk Ville city and Oknha Mong Port (private).



Source: MPWT

1). Phnom Penh port

The Phnom Penh port is the country's traditional river port, accessible to vessels from the South China Sea through Vietnam. Phnom Penh port is located in the city, on the Sap river some 3-4 km from its junction with the Mekong. It is some 348 km from the mouth of the Mekong of which about 102 km is in Cambodia and the rest in Vietnam. The distance from Singapore is about 1,450 km. Vessels of up to 2,000 DWT-can use the route without difficulty, and 5,000 DWT boats can pass the entrance to the Mekong (the 'Main bottleneck) on favourable tides. Regular dredging is necessary at three points in Cambodia for the 5,000.DWT vessels to reach Phnom Penh. The port serves up to 150 ships per year, including 3 Singapore- based cargo vessels which take 10-12 days for the return voyage.

Phnom Penh Port is under the management of state enterprise supervised by MPWT and Ministry of Economy and Finance. This autonomous enterprise was established by Sub-Decree 51, dated 17 July 1998.

a. Phnom Penh Port's Infrastructure

There are three Phnom Penh Ports: two main-cargo operational ports (Port No. 1 and Port No. 2) and another one is in the construction stage (Port No. 3):

- Port No. 1 (the main port) consists of a 184-m long pier built in reinforced concrete, plus three 0 pontoons for sea-going vessels. There are two berths, known as Berths 4 and 5, which can accommodate ships up to 2,000 DWT and 4,000 DWT, respectively. Some 540 m of domestic pontoon capacity is available for riverine ships and barges of up to 100 m or 1,800-2,000 tonnes. The pontoons are served by lighters and junks. There are other berths available for small craft. There are 12 depots of 2,700 sq m and 5,910 tonnes storage capacity within some 180 m of the berths, plus open storage of some 4,300 sq. m. There is another warehouse complex at Kilometer 6 (Phnom Penh) having 15 sheds with a total capacity of 70,000 tonnes and 8 sheds of nearly 4,000 tonnes. Although actual crane capacity is not dear, there are 12 cranes- i.e. 2-25 tonne units, 4-16 tonne and 6-6.5 tonne cranes.
 - **Container Terminal:** ICD: ∻ Ouay: 20m x 300m ∻ Area: 92 000m2 Berthing Capacity: 3 vessels at ∻ one time ∻ Passenger Terminal: ∻
 - ∻ 2 Pontoons of 15m x 45m each
- **Domestic Port:**
- Length 333m
- Inter Provinces: PP Kg. Cham,
 - ∻ Phnom Penh - Siem Reap, & others
- Port No. 2, about 1 km south of the main area, consists of two 45 m by 10 m steel pontoons. Due to 0 the long and narrow bridges and the seasonal variation in water levels, these two berths cannot be reached by equipment and are limited to bagged or other light traffic. The capacity of the main port (No. 1) has been estimated at about 150,000 tonnes per year, a figure already exceeded. This port is now to be rebuilt with the aid of a Japanese grant. The improvements are expected to increase the capacity to some 566,000 tonnes per year. As an interim measure, Port No. 2 will be rehabilitated under a World Bank credit. -When the improvements to Port No. 1 are completed, Port No. 2 could perhaps revert to domestic use (up to 1991, Port No. 2 was for domestic use only).
- Port No. 3: Because of several restriction to run 1st and 2nd ports, as well as their capacities are getting 0 full, the third port is being constructed:
 - Location: 25km downsteam from the 2nd ports in Phnom Penh (Along NR1 along Mekong • River)
 - Funding : Chinese softloan of 28 million USD •
 - Contractor: Shanghai Construction (Group) General Company
 - Construction Period: 30 months (Construction of infrastrastructure)
 - Request further budget to finance superstructure
 - Initial capacity: 120,000 ETUs/Year, Total Capacity = 300,000 TEUs/year
 - Berth = $22m \times 300m$
 - Port Area = 12 ha
 - To be operational by 2012

b. Phnom Penh Port's Equipment

Virtually all equipment at Ports 1 and 2 will be repaired or renewed under the two projects now getting under way. Port No. 1 will have adequate container handling equipment for the first time, and a new workshop.

Table 3-1: Status of equipments at Phnom Penh Port

Handling Equipments	Specification and quantity	
Crane	6.5Ton: 03 units, 16Ton: 01 units, 25Ton: 03 units,	
Claire	50Ton: 1 unit, 70Ton: 1 unit, 80Ton: 1 unit, 100Ton: 1 unit	
Forklift	3.5Ton: 5 units, 6Ton: 3 units, 25Ton: 1 unit	
Con-stacker	45Ton: 2 units	
Sky-stacker	18Ton: 1 unit	
Truck	08 units	
Trailer	for 20' container: 6 units	
Tugboat	550HP 1 unit, 680HP: 1 unit	
Dredger N°1	Main engine: 840HP, Auxiliary engine: 150HP, Built: 1966,	
Diedger in T	Dredging depth: 12m	
Dredger N°2	Main engine: 1,200HP, Auxiliary engine: 400HP, Built:1989,	
Dieugei IV 2	Dredging depth: 15m	

Sourse PAS

c. Shipping companies

Several shipping companies made called at Phnom Penh Port:

- Sovereign base logistics company
 - 03 vessles (100 TEUs)
 - 02 Calls per weeks
 - 02 floating cranes and some trucks
- o Gemadept Company
 - 03 Vessels (40 TEUs)
 - 02 Calls per weeks
- Hai Minh Company
- Other companies do not have own vessel (MOL, Hyundai, Hanjin)

d. Phnom Penh Port's Oil terminals

Oil is handled at separate terminals, at Km 4 and Km 13 north of the city on the Tonle Sap river. These are served by 600-1,000 DWT boats and also by Road 5.

Port Name Channel		Berth					Other Facilities & Remarks	
r of t Name	Channel	Name	Structure	Length	Depth	Year	Other Facilities & Remarks	
	Maintenance	Port No.1						
	dredging	No.1	T	T 1	5.0m	-	[Container Yards]	
	(at Chaktomok)	No.2	Jetty, apron width 20m	Total 300m	5.0m	-	2 yards for laden containers, 1 yards for empty containers	
	Depth: 7m Width: 60m Length: 1,290m Volume: 159,648m ³	No.3			5.0m	-	yards for empty containers	
Phnom Penh		Port No.2 (for passengers)						
Port		No.5b	Pontoon	15x45	3.5m	-	1km downstream from Port No.1	
		No.5c	Pontoon	15x45	3.5m	-		
		(Private Facilities)					Determine A and 121-mean data and	
		-	8 facilities for oil berges	-	ip size from 0-1,000DWT		Between 4 and 13km upstream from Phnom Penh	

Table 3-2: Status of facilities at Phnom Penh Port

Source: Prepared based on the Study on the Master Plan for Maritime and Port Sectors in Cambodia, March 2007 JICA (Updated by PAS)

2) Sihanouk ville port

The Port of Sihanouk Ville, situated in mouth of the Bay of Kompong Som, is the principal and only deep-water maritime port of the Kingdom of Cambodia. Kompong Som's natural advantages include deep water inshore and a degree of natural protection from storms provided by a string of islands across the mouth of the bay. The port was built in 1959 with a total capacity of 1.2 million encompassing the old French-built wharf and adjacent new facilities. The capacity of Sihanouk Ville port, in its present condition, is estimated at about 950,000 tonnes per year, excluding POL which has separate facilities. This is about twice its present traffic. The port can accommodate ships of 10,000 Dead Weight Ton (DWT).

The main access to the port is via a 5 km fairway channel, marked by buoys and leading lights for daylight navigation only. Due to rocky outcrops in the channel, the entrance to the port is restricted to vessels with a draft of less than 8.5 m. In practice boats of up to about 10,000 DWT can use the port. The port is located 540 nautical miles (1000 km) from Singapore.

On the land side, the port is served by NR4, NR3 (To Phnom Penh) and NR48 (To Koh Kong) and the railway $_{\rm Page\,-\,25\,-}$

Overview on Transport Infrastructure Sectors in the Kingdom of Cambodia (March 2010, IRITWG) SL, completed in 1969, which takes a more southerly route via Kampot. Roads within Sihanouk Ville municipality itself are all hard surfaced, albeit of somewhat lesser quality and poorer condition than NR4.

The development of Sihanouk Ville port has been taking places several occasions:

- 1956-1959: Construction of Old Jetty with 290m long by 28m width and 9m draft (Donated by French Government)
- o 1967-1970: Construction of New Quay with 350m long by -10.5m draft
- 1986-1987: Conducted a Feasibility Study on the Development of Sihanouk Ville Port and Rehabilitation of Old Jetty with Technical Assistance of the former Union Society Soviet Republic (USSR) by using the National Budget.
- 1993: Adapted Cargo Transport Facilities from General Cargo to Containerized Cargo Transport System.
- o 1996: Rehabilitation of Old Jetty by using ADB's fund.
- o 1997- Present: PAS's Development by using Japanese ODA Loans.
 - Sihanoukville Port Urgent Rehabilitation Project, JBIC Loan N° CP-P3
 - Loan Amount: JP¥ 4,142,000,000
 - Consulting Services: Pacific Consultants International (PCI)
 - Civil Works: (February 2000)
 - Contractor: Penta-Ocean/Italian-Thai JV (March 2002- March 2005)
 - Scope of Works:
 - ♦ Dredging of Port Basin & Approach Channel : 758,800m³ (-9m)

: 7 sets

: 95.000m³

- ♦ Construction of Container Berth with 240m long (-11.5m)
- ♦ Container Yard Pavement : 54,000m²
- ♦ Access Road & Diversion Road : 16,800m²
- ♦ Navigation Aid (Buoy)
- ♦ Generator Houses & Generator Sets (800KW x 3): 03 Sets
- ♦ Weighing Bridge (60ton Capacity) : 01 Set
- ♦ Gate Facilities (5 lanes) & Yard Fence : 928m.etc.
- Sihanoukville Port Urgent Expansion Project, JBIC Loan N° CP-P4
 - Loan Amount: JP¥ 4,313,000,000.-
 - Consulting Services: Pacific Consultants International (PCI)
 - Civil Works: March 2005
 - Contractor: Penta-Ocean/Italian-Thai JV (October 2005- June 2007)
 - Scope of Works:
 - ♦ Dredging of Port Basin & Approach Channel: 622,000m³ (-10m)
 - ♦ Construction of Container Berth with 160m long (-11.5m)
 - ♦ Reclamation Works
 - ♦ Administration One-Stop Service Buildingetc.
 - ♦ Procurement of Equipment:
 - Supplier: Mitsui Engineering & Shipbuilding Co., Ltd (June 2007- March 2010)
 - ♦ Project Cost: JP¥ 2,381,197,360.
 - ♦ QGC : 02 Units; RTG : 05 Units; Terminal Tractor & Chassis: 08 Units; and Container Terminal Computer Systems : 01 Set
 - Sihanoukville Port SEZ Development Project, JBIC Loan Nº CP-P6
 - Loan Amount: JP¥ 318,000,000
 - Consulting Services: PCI in association with NK & KCEC (May 2007-July 2009)
 - Scope of Works:
 - ♦ Development Strategy Study Services
 - ♦ Engineering Services:
 - Review on Previous Report of the Feasibility Study
 - Investigation of Site Conditions Stage
 - Detailed Design Stage
 - Tender Assistance Stage
 - Operation and Management Study Services
 - Sihanoukville Port SEZ Development Project, Loan Nº CP-P8 (Phase II)
 - Loan Amount: JP¥ 3,651,000,000
 - Consulting Services: Nippon Koei Co., Ltd in association with KRI Corp.
 - (Promotion & Operation): Estimated Feb. 2009
 - Consulting Services: Nippon Koei Co., Ltd in association with KCC Co., Ltd

- (Construction Supervision): Estimated March 2009
- Civil Works:
 - ♦ Under Processes of Contractor Selection
 - ♦ Issuance of Final Registration Certificate by CSEZB: September 2000
 - ♦ Estimated Construction Works: July 2009-April 2011
 - ♦ Marketing Promotion (Sale of Lots): May 2009
 - ♦ Construction Works by Tenant in SEZ: July 2010
- Scope of Works:
 - ♦ Construction of Access Road into SEZ Area and Bridge over Railroad.
 - ♦ Land filling of approximately 500,000 m³
 - ♦ Cutting of approximately 160,000 m³
 - ♦ Site grading of approximately 550,000 m²
 - ♦ Road works consisting of asphalt concrete road of approx. 75,000m²,
 - ♦ RC Road 15,000 m², Parking Pavement 8,400 m² and Side-walk 7,500m², etc.,
 - → Green Area Preparation of approximately 52,000 m²
 - Construction of Buildings consisting of Administration Building; approx.1,260 m²,
 - ♦ Maintenance Management Building; approx. 365m², Service
 - ♦ Apartment: 20 lots x approx.100 m², Dormitory: 2Units x approx.2,000m², Main Gate and Sub Gate, etc.,
- Marketing promotion for Land Lots & Size for Land Lease (March 2010)
 - Big Lot: 3.5ha x 02 Lots = 07ha
 - Medium Lot: $2ha \times 10 Lots = 20ha$
 - Small Lot: 1ha x 22 Lots = 22ha
 - Total: 34 Lots = 49 ha

a. Sihanouk Ville Port's Infrastructure

Sihanouk Ville Port has two wharfs:

- The Old Jetty, with berths for two10,000 DWT and two 7,000 DWT vessels at a time. The wharf has a total length of 570 meters with a reported depth alongside of 8.5 meters. The jetty had been repaired under the ADB's Special Rehabilitation Assistance Project (SRAP);
- The "new" wharf", 350 m long and designed for a depth of 10.5 m. Due to situation this has been reduced to 8.5m only, however. The pavement of the apron is worn out and damaged.

The 'new" wharf area is sheltered by two breakwaters. The northern one was never completed, however, with the result that the entrance is some 200 m wider than planned. This may be aggravating some problems of waves and situation in the harbor.

Port Name	Channel			Berth			Other Facilities & Remarks
	Chailliei	Name	Structure	Length	Depth	Year	Other Pacifices & Remarks
	[South Channel]	Old Jetty	Jetty	290m	9.0m	1960	[Warehouses]
	Length 5.5km	Old Jetty	Jetty	290m	8.0m	1960	5 buildings, 36,000m ² [Container yard]
	Depth: 8.4m Width: 80-100m [North Channel] Length 1km Depth: 10m Width: 150-200m	New Quay	Concrete Block-	350m	(10.5) m	1969	3 yards, $174,000$ m ²
Sihanouk Ville Port		Container Berth	Concrete Block-	400m	10.0(11 .5)m	2007	
		(Private Facilities)					
		Sokimex	Jetty	200m	9.2m	-	
		-	Pontoon		6.5m	-	-
		-	Stone Wharf	53m	4.2m	-	
							Source: PAS

 Table 3-3: Infrastructure at Sihanouk Ville Port

b. Sihanouk Ville Port's Oil Terminal

Sihanouk Ville's oil terminal for the POL traffic is some 10 km north of the main port. This was originally an oil refinery, opened in 1969 and destroyed a year later at the outset of civil war. Its jetty has a draft of some 4.5 m and is used by the State Fuel Company and Shell to import refined oil in 1,500 DWT vessels from Singapore. The terminal is rail connected. Storage of 60,000 cu.m is in use, and another 80,000-100,000 cu.m may be possible to repair. The oil refinery is believed to be beyond repair.

There are periodic calls for the jetty and associated pipelines to be extended to their planned size, in order to reach a water depth of 10.5 m. Tankers of some 10,000 DWT would then be able to call. The Shell oil company is discussing a 'smaller project with CKC at present. This could either increase the length of the jetty to enable more 1,500 DWT boats to call, or dredge to allow 2,500 DWT boats to reach the jetty, or contain elements of both ideas.

Port Name	Channel	Berth					Other Facilities & Remarks
r or t Ivanie	Channel	Name	Structure	Length	Depth	Year	Other Facilities & Remarks
	[South Channel]	No. 1-2	Jetty	290m	9.0m	1960	[Warehouses]
	Length 5.5km Depth: 8.4m Width: 80-100m [North Channel] Length 1km Depth: 10m Width: 150-200m	No. 3-4	Jetty	290m	9.0m	1960	5 buildings, 36,600m ² [Container yard]
		No. 5-7	-	350m	9.0m	2007	$3 \text{ yards}, 110,000\text{m}^2$
Sihanouk		No. 8-9	-	400m	10.0m	2007	5 yards, 110,000m
Ville Port		(Private Facilities)					
		Sokimex	Jetty	200m	9.2m	-	_
		-	Pontoon	110m	6.5m	-	
	Widdii. 150-20011	-	Stone Wharf	53m	4.2m	-	

Table 3-4: Status of facilities at Sihanouk Ville Port Port

Source: Prepared based on the Study on the Master Plan for Maritime and Port Sectors in Cambodia, March 2007 JICA (Updated by PAS)

c. Sihanouk Ville Port's New Quay

In accordance with the rapid increase of sea transport the Royal Government had extended another new wharf locating in the northeast. This wharf (namely New Port) is a quay completed its construction in 1969 with 350m long by -10m draft (currently 8.5m) and can accommodate three vessels for offloading and loading cargoes.

d. Sihanouk Ville Port's Anchorage

Can be communicated and each working from 7:00 to 17:30 or by one hour before arriving ship call, VHF channel N $^{\circ}$ 16 (156.80MHZ).

There are three anchorage areas

- Northern Anchorage 10 ° 39'5N, 103 ° 29'0E
- o Southern Anchorage 10 ° 36'0'N, 103 °28'5E
- Tanker Anchorage 10 ° 39.5'N, 103 ° 25.7'E

e. Sihanouk Ville Port's Storage facilities

Several warehouses are available providing a total storage area of approximately 6,000 square meters. The two wharfs have a total of five warehouses with the total area of 36,000m2 and total storage capacity up to 84,000 tons, one of which is being let out to an oil exploration company. The warehouses have been under-utilized in recent years because of their poor condition, particularly their leaky roofs. Warehouses 1, 2 and 4 are now being repaired under the SRA Project. They have a combined capacity of about 36,000 cub.m. Warehouse 3 was repaired earlier with domestic funds. Container storage and handling is also available. The container yard is 50,000 square meters in area. Regular and direct shipping links with Singapore and Bangkok are in place, with Cambodian-flag shipping (Camtran Ship) being the dominant carrier. In 1993, 15,000 TEU's (20 food equivalents) passed through Sihanouk Ville Port. An estimated 80 percent of the containers had origin/destination in Singapore. Behind the warehouses fronting the new wharf, there are railway platforms and tracks as well as a container parking area of some 17,600 sq.m. The container area is now being resurfaced under SRAP. Both wharves are also rail-connected.

Table 3-5:	Warehouses	at Sihanouk	Ville Port
------------	------------	-------------	------------

Terminal	Size (m2)	Capacity	Quantity
New Container terminal	64,000	4,578(TEUs)	01
Laden Container Yard	500	1,350(TEUs)	01
Empty Container Yard	3,500	2,052(TEUs)	01
Warehouses	36,000	84,000T	05
Reefer Container		54 Sockets	01
			Source: PAS

Capacity of Container Terminal

• Maximum Storage Capacity: 7.900 TEU

• Terminal Maximum Capacity: 390.000 TEU/Year

o Average Productivity: 25box/Unit/Hour/Crane

Capacity of General Cargo Terminal Maximum Storage Capacity: 2,500,000 Ton Warehouse Maximum Capacity: 84,000 Ton Terminal Maximum Capacity: 2,700,000 Ton

0

0

0

f. Sihanouk Ville Port's Service Equipment

In order to timely service the market-economic situation and adhere to safety performance in providing service to customers, PAS has prepared its operating facilities as follow:

	Main of Navigation		Cargo Handling Fa	acilities	
0	Tug boat 1800HP 01Unit	0	Quay Gantry Cranes (QGC)-48T	:	02
0	Tug boat 1600HP 02Unit	0	Mobile Harbor Cranes 64T	:	02
0	Tug boat 800HP 02Unit	0	Rubber Tyred Gantry Cranes (RTG)- 35T:	07	
0	Pilot boat 01Unit	0	Super Stackers 45T	:	06
0	Mooring boat 01Unit	0	Empty Stacker 7.5T	:	02
0	Speed boat 01Unit	0	Chassis/Trailers 20'-40'	:	25
0	Patrol boat 01Unit	0	Shore Cranes 10-50T	:	08
		0	Forklifts 5-25T	:	10
		0	Trucks 10-20T	:	10

Source: PAS

g. Ship call at Sihanouk Ville Port

As of 2008, there were 10 type of ship consist of 626 ship had been registered out of which 467 were foreign owned by 22 countries.

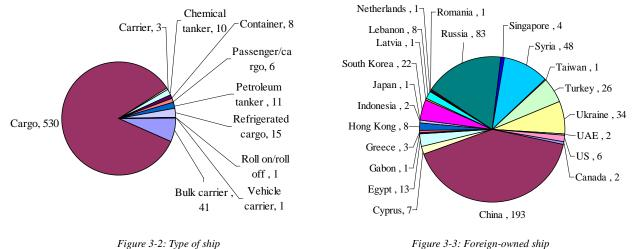


Figure 3-2: Type of ship

Source: CIA fact book

5 companies had their ship called regularly at Sihanouk Ville port:

Table 3-6:	Ship	call at	Sihanouk	Ville port
rable 5 0.	Ship	cun un	Sincinoun	ruc pon

No.	Shipping Line	Number of call/week	Maritime Route	Schedule
			TPP – SIN – SIH – TH.SGZ	Wed Wed.
1	Maersk Sealand (MCC)	3 calls	HCM – SIH – LCB – HCM – HKG – TW.KAO –	Wed Thu.
			TPP - SIN - SIH	Fri. – Sat.
			SIN – SIH – TH.SGZ – SIN	Wed Thur.
2	RCL	3 calls	HKG – SIH – TH.SGZ – SKG	Thur. – Fri.
			SIN – KUANTAN – SIH – TH.SGZ	Fri. – Sat.
3	American President Line (APL)	1 call	SIN – SIH – SIN	Fri. – Sat.
4	ITL	1 call	SIN – TH.SGZ – SIH – SIN	Fri. – Sat.
5	Cosco Toho Shipping (COTS)	2 calls per month	THAI – SIH – THAI	Not scheduled
				Source: PAS

Note :

- SIH Sihanouk Ville, Cambodia 1.
- 2. HCM - Hochiminh Port, Vietnam
- LCB Leam Chabang Port, Thailand 3.
- 4. TPP - Tanjung Pelapas Port, Malaysia

- HKG Hong Kong Port, Hong Kong 5.
- TW.KAO Kaoshung Port, Taiwan 6.
- 7. TH.SGZ - Songkla, Thailand
- SIN Singapore Port, Singapore 8.
- 9. KUANTAN - Kuantan Port, Malaysia

3). The dry port

In 1993 Slhanoukville port suggested the concept of an inland clearance depot ('dry port') in the Phnom Penh area. Containers arriving in Sihanouk Ville could be taken by road or rail to the dry port for customs clearance, saving time and reducing inconvenience for customers based in Phnom Penh. In October 1994, it was announced that the project would go ahead under a join venture agreement with a private Singapore company. Soon after several more dry ports had been constructed by privately own companies under the scheme of Build Operate Own (BOO) to help facilitate the maritime transportation.

Overview on Transport Infrastructure Sectors in the Kingdom of Cambodia (March 2010, IRITWG)

No.	Project	Company	Investment scheme	Cost in Million USD	Between	Period (year)	Project Start
1	Construction of dry port at Poi Pet	LY SAYKHENG Co.,LTD	BOO		MEF and Private	-	2002
2	Construction of dry port at Bavet	HAN SENG LAND and PROPERTY Co.,LTD	BOO		MEF and Private	-	2002
3	Construction of dry port at Poi Pet	CHHAY CHHAY INVESTMEN LTD	BOO		MEF and Private	-	on studying
4	Construction of dry port at Km 6 Phnom Penh	GREEN TRADE COMPANY	-	-	MEF and Private	-	on studying
5	Construction of dry port at Chomchov NR3	OLAIR WORLDWIDE LOGISTIC CO., LTD.	BOO	2,5	MEF and Private	-	Licensed: July 2007
6	Construction of dry port at Chomchov NR4	TENG LAY IMPORT EXPORT AND TRANSPORT CO., LTD.	BOO	6.2	MEF and Private	-	Licensed: July 2007

Table 3-7: Dry port

4) Maritime port

Beside Sihanouk Ville port located in newly established Sihanouk Ville province, Cambodia maritime ports located mainly in Koh Kong and Kampot provinces.

a. Port at Koh Kong

The Koh Kong provincial port is really a system of three ports. Vessels entering Cambodia from Singapore, Malaysia or Thailand call first at Paklong, on the Gulf of Siam about 15 km from the Thai border, for customs clearance and other formalities. Up to 300-tonne capacity boats can be accepted, or 500 tonnes at anchorage. The 300-tonne boats can then proceed across the bay to Koh Kong town for unloading or transhipment to smaller vessels if required.

Koh Kong is a small provincial capital with no road access to the rest of Cambodia. Road 43 can only be used (with difficulty) by motor cycles at present. Thus after clearance most boats proceed to another provincial port at Sre Ambel, at an inlet the Kompong Som Bay near Road 4, some 170 km from Phnom Penh. Sre Ambel can only accept 120-130 tonnes boats, however. Traffic that arrives at Koh Kong in larger boats has to be transhipped between vessels at Paklong or Koh Kong town.

Paklong and Koh Kong have quite good but limited facilities and are very congested, particularly Paklong. There is some warehousing in Koh Kong town to support the transhipment activity. Koh Kong is also a quite an important fishing port, from which about 16,000 tonnes were exported to Thailand in 1993.

b. Ports at Kampot

Cambodia's other seaports are at Kampot., 148km from Phnom Penh along Road 3 or 166km by rail. The port is situated in the town on a river bank 4 km from the sea. Of the minor ports, Kampot is the most important coastal facility. It was more important before 1975 when it had better facilities and was able to take vessels of up to 150 tonnes or more. It is a lighter port, with two main approaches from the sea, one of which has fairway depths of 10 m to within 11 km of the port. The other southern channel could accommodate vessels of less than 4.6 m draft. There are three channels through which junks and lighters could enter the river to reach Kampot. A wooden jetty can be used by 30-40 tonne boats. There is a regular trade with Koh Kong, for exchange of goods with Thailand, but Kampot port is not itself used for international traffic.

No.	Project	Company	Investment scheme	Cost in Million USD	Between	Period (year)	Project Start
1	Port for Petroleum at Stoeung hav	SOKIMEX			Port Authority of Sihanouk Ville and Private		2001
2	OKNHA MONG PORT at Sre Ombel	OKNHA MONG PORT Co ,LTD	BOO		-	-	2004
3	Port for Petroleum at Stoeung hav	TELA PETROLEUM GROUP INVESTMENT CO.,LTD	BOO	14.50	Port Authority f Sihanouk Ville and Private	-	2004
4	International Port at Stoeung hav	ATTWOOD IMPORT EXPORT Co.,LTD	-	30.00	-	-	on studying
5	International Port at	KAMPORT PORT Co.,LTD	-	9.00	-	-	on the

Table 3-8: Cambodia's minor sea ports

		Overview on Transport Infra	astructure Sector	s in the King	gdom of Cambodia (March 2010), IRITWG)
No.	Project	Company	Investment scheme	Cost in Million USD	Between	Period (year)	Project Start
	Kampot						way
6	International Tourist Port at Kaeb	Aussic-Cam Group Investment and Development Co., Ltd (Local)	ВОТ		MPWT and Private		
7	International Tourist Port at Kaeb	Rotong Development Co., Ltd	BOT		MPWT and Private		
8	Commercial Port at Kaeb	KAEB POWER SUPLLY CO.,LTD	BOT	41	MPWT and Private	-	

Source: MPWT

3.3. Existing port traffic

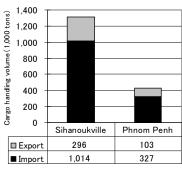
The total traffic through the two main ports increased steadily from their construction in the 1950s to a peak of some 1.5 million tonnes in 1965 (including POL products). No reliable statistics are available for the 1970s. Since 1985, the total port traffic has recovered from 236,000 tonnes to almost one million tonnes in 1993. The Phnom Penh Port continued to handle most of the port traffic through the early 1960s, with close to one million tonnes in 1962-63. During the mid-1960s much of the traffic to and from countries unfriendly to South Vietnam had to be diverted via Sihanouk Ville. The new wharf was added and the southern railway line was constructed. In 1965 Sihanouk Ville handled two thirds of the total port traffic or about one million tonnes. The constraint on traffic through Vietnam was subsequently removed. Traditional volume exports via Sihanouk Ville (such as rice) decreased and since 1985 Phnom Penh has again carried more traffic than Sihanouk Ville every year.

At Sihanouk Ville some two-thirds of the traffic is imports and one-third exports. Cement and construction materials made up nearly three-quarters of the non-fuel imports in 1993. Most of the export was timber, logs and construction materials. In Phnom Penh as much as 92% of the 1993 traffic was made up of import mostly fuel but also nearly 100,000 tonnes of general cargo. The major exports are rubber and maize. j Very few containers are handled in Phnom Penh although there is some evidence. that the number is understated in the official statistics. Even if this is so, the number is still small. In contrast Sihanouk Ville is becoming increasingly important as, a container port. Three shipping lines make regular weekly or fortnightly calls at Sihanouk Ville with containers from Singapore. Some 15,000 containers used the port in 1993, and the 1994 total is expected to be at least 18,000.

Singapore is the predominant overseas origin-destination for all three international ports (including Koh Kong). Although size breakdown is not available so the figures may not indicate the capacities on each route a small survey by the MPWT in Phnom Penh Port in 1992 gave the following results: It is believed that the import of oil through Sihanouk Ville by the Shell company is now reaching an annual rate of some 60,000 tonnes a year, well above the 1993 level Shell has invested in a new fleet of road Tankers. The oil import via Phnom Penh during 1994 is estimated at some 300,000 tonnes.

3.4. Status of Current Port Usage

Sihanouk Ville Port has a cargo handling volume of approximately 1.6 million tons, and Phnom Penh Port, approximately 740,000 tons. Both ports have been steadily expanding their handling volume, and have shown particularly remarkable increase in the handling volume of containers. Sihanouk Ville Port accommodated approximately 700 vessels in 2005, and Phnom Penh Port 1,070 vessels (mostly small barges). Container vessels account for 60% of vessels entering Sihanouk Ville Port. On the other hand, tanker barges account for 65% of vessels in Phnom Penh Port. At Sihanouk Ville Port, the development of a special economic development zone of 70ha that is integral with the port is underway with Japanese aid, in conjunction with the development of a container terminal. Six offshore oil fields are being developed off the coast of Sihanouk Ville Port. As a supply base for their development, materials and equipment for trial exploration and drilling are stored and supplied at Sihanouk Ville Port.



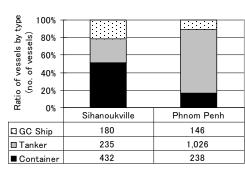


Figure 3-5: Number of vessels (2009)

100,000

80.000

60.000

40,000

20,000

Ē

Source: PAS & PAP

Figure 3-4: Annual cargo handling volume (2009)

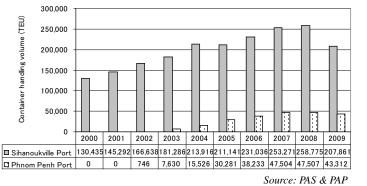


Figure 3-6: Trends in container cargo volume (2009)

Cement

rt), 2.9%

(Imp

Figure 3-8: Composition of items handled

at Sihanouk Ville Port (2009)

Steel (Import),

0.6%

Fuel (Import),

30.1%

Steam Coal

(Import), 6.2%

Salt (Import),

1.6%

General Cargo

(Import), 0.9%

Machinary

(Import), 0.8%

Containerized

Cargo

(Export),

15.8%

Containerized

Cargo

(Import),

41.2%

140

120

100

80

60 40

20

0

Export

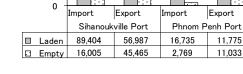
🗖 Import

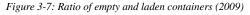
2007

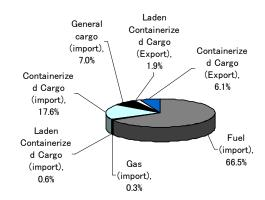
126,538

126,733

Containers

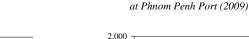


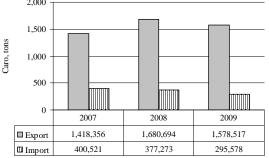




Source: PAS & PAP

Figure 3-9: Composition of items handled





Source: PAS & PAP

Figure 3-10: Import and Export Container at Sihanouk Ville port in 2009

2008

129,618

129,157

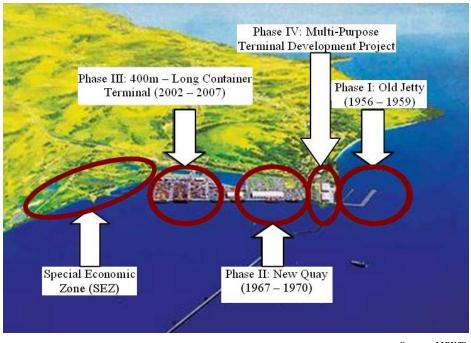
Figure 3-11: Import and Export at Sihanouk Ville port in 2009

2009

105,409

102,452

3.5. Future Development Plan



Source: MPWT

Figure 3-12: Long Term Development Plan (up to 2015)

Since the obtaining Special Economic Zone (SEZ) status (registered at CDC on September 2008 and received sub-decree on establishing of SEZ on 2nd September 2009), Construction works to create infrastructure at SEZ had started since October 2009 and expected to be completed by 2011. The Development Plan of PAS for 05 Year-Period (2009-2014) are:

1) Hardware development

- a. Continuous Construction of Sihanouk Ville Port Urgent SEZ Development Project (2009-2011)
 - o Location behind Sihanouk Ville Port with 70ha
 - o Land Filling and Cutting with approx. 660,000m³
 - Access Road into SEZ Area with Bridge over Railroad
 - Administration Building for Port SEZ =1,260m², Road works: 75,000m², RC Road: 15,000 m²,
 - Parking Pavement: 8,400 m² and Side-walk: 7,500m², etc., Utility Works: Communication Systems, Electricity Works...
 - o Container Freight Station (CFS),
 - o Water Waste Treatment Plant
 - o SEZ Boundary Fence, Main Gate and Sub Gate etc.
- b. Sihanouk Ville Port Multipurpose Terminal Development Project (2009-2014)
 - o Project Cost:US\$ 87,882,000 (US\$74.5 Mil. + US\$13.3Mil.)
 - Multipurpose Terminal = Depth:-13.5m with length: 260m
 - Supply Base Berth = Depth: -7.5m with length: 200m
 - o Dredging Works = 1,840,000 m³
 - Reclamation Works = 154,000m³
 - Yard Pavement Works = 226,000m²
 - Procurement of Tugboat 01 Unit with Capacity of 3000 HP
 - Navigation Aids with 05 Sets of light buoys.
 - Estimated Construction Period = Nov.2011-April 2014
 - Estimated Start of Operation = May 2014
 - o EIRR = 17.30% FIRR = 8.10%
- c. Transfer the Old Jetty to be a Passenger Terminal (2010-2012)
 - \circ Project Cost = US\$ 1,500,000

- Scope of Works:
 - Construction of Terminal Building.
 - Maintenance and Transfer the Old Jetty to be a Passenger Terminal.
 - Equip with Monitor & Control Systems.
 - Construction of Office Building.
- d. Sihanoukville Port SEZ Development Project Phase III (2011-2015)
 - Project Location: Poimachov Village (17Km east of PAS) with 160ha
 - Project Cost = US\$ 35,000,000
- e. Reinforcement of Port Security and Safety in Maritime System (2010-2012)
 - Project Amount: US\$ 5,000,000
 - Scope of Works:
 - Fires Fighting Engines : 02 Units
 - Navigation Aids (Light Buoys) : 03 Sets
 - Light House for Navigation Aids : 02 Units
 - Procurement of Mooring Boat : 01 Unit ... etc
- f. The Study on Next Development Plan of New Container Terminal with -14m draft (2010-2011)

2) Software Development

- a. Increasing the activities of cargo/container handling operations in order to reach the volume of cargo throughput up to 3.5 Million tons by 2015.
- b. Improving the quality of operating services in accordance with the International Standard (Productivity, Effective Services & Smooth Services) by equipping Hi-Tech heavy handling equipment.
- c. Reducing the long administrative procedures by establishing One-stop Services Station to be equipped with Computer System and EDI.
- d. Reducing the service costs and conducting the accountancy for Port.
- e. Strengthening and preventing the terrorism by installing the control system equipment, security fences, and other emergency alarms system in order to prevent terrorism in the port area.
- f. Improving and strengthening security & safety activities and protecting the national environment.
- g. Integration into the region with other Asian Ports, especially members of APA.

4. INLAND WATERWAY TRANSPORT (IWT)

4.1. Background

Historically, inland water transport (IWT) has been the most reliable and conventional form of transport in Cambodia. Although it was thought before the 1970s that road and rail transport might replace it, it is now clear that IWT still remains the most important traditional and most useful mode of transport. The port is located along the main rivers: Mekong, Tonle Sap and Bassac rivers.

4.2. Present State of River Navigation

Cambodia's navigable inland waterways measure a total length of 1,750km. The Mekong mainstream accounts for 30% of the total, the Tonle Sap River 15%, the Bassac River 5%, and other tributaries 50%. Year-round navigation is possible through 580km long and a third of the width of the river. Inadequate dredging and navigation aids have been impediments to increased use of these waterways.

1) The Mekong in Cambodia

For the 102 km stretch between the border and Phnom Penh, the bends of the river prevent the passage of vessels more than 110m long. For existing cargo vessel designs this probably means a limitation of about 7,000 dwt. Boats up to 150 tonne capacity can be used as far as Kratie. Larger boats can be used at high water. At low water the 600-tonne boat can only carry 80 tonnes to Kratie while the 80- 130 tonne boats can usually carry 50-60 tonnes. Between Kratie and Stung Treng (120 km) 50- tonne boats can pass without difficulty in the rainy season but at low water levels the rocky conditions limit passable to smaller vessels of up to 20 tonnes. Above Stung Treng to Veunkham just across the Lao border only small boats can pass some 10-15 tonnes at low water and perhaps 50 tonnes a high water.

The Master Plan on Waterborne Transport in the Mekong River System in Cambodia, was developed in 2006, under the assistance of the Belgian Technical Cooperation. The Master Plan set out 60 action plans for the development of inland waterways transport in Cambodia. Some of the action plans are now under implementation.

2) Tonle Sap River and lake

On the Tonle Sap river the draft is about 1 m in the dry season but can reach up to 4 m in the rainy season. There is a water depth of only 0.5 m at the entrance to the Great Lake in the dry season. Some traffic between Phnom Penh and Siem Reap, for example goes by road from Phnom Penh to the Lake and then proceeds by boat at Kampong Chhnang or Battambang provinces. A high water boats up to 150 tonne capacity can be used between Phnom Penh and the Lake.

3) Bassac and other navigable waterways

The main other waterway of importance for commercial river transport is the Bassac which links Phnom Penh with Chau Doc, the capital of Vietnam's An Giang Province. This can be used by 100-tonne boats and it also has a network of tributaries and canals mostly in Takeo province which can take up to 100 tonne boats at high water but loads can be limited to 10 tonnes at low water. Most vessels on this network are in the 20-30 tonne range and are used for trade between Takeo and the Vietnam delta area. There is a small international port at Kompong Ampil in Takeo province, which is used by trucks from Phnom Penh.

River	River Section	Length	Year-round navigation possible?	Vessel Size R	estriction (DWT)
Kivei	Kiver Section	(km)	rear-round navigation possible:	Low Water	Mean-high water
	Golden Triangle - Luang Prabang	362	Yes - but is limited by rocky passages and strong currents		60
Mekong	Luang Prabang - Vientiane	425	Yes - but requires small boats and skilled pilots during dry season	15	60
Mainstream	Vientiane - Savannakhet	459	Yes	200	500
	Savannakhet - Pakse	261	No "high water" only navigation possible	Less than 10	50
	Pakse - Khinak	151	Yes	50	
	Khinak - Veune Kham	14	No - navigation not possible at any time due		

Table 4-1: Maximum navigable vessel size in the Mekong River basin by section

		1. ansport	Infrastructure Sectors in the Kingdom of Can Khone Falls	incount (march	<u></u>
	Veune Kham - Stung Treng	30	Yes - with size limitations at low water	15	50
	Stung Treng - Kratie	128	Yes - with size limitations at low water	20	50
	Kratie - Kampong Cham	121	Yes	80	400
	Kampong Cham - Phnom Penh	100	Yes - navigable by sea-going ships	2,000	
	Phnom Penh - Junction of Vam Nao Pass	154	Yes - navigable by sea-going ships	3,000-4,000	5,000
	Vam Nao pass - South China Sea	194	Yes - navigable by sea-going ships	3,000-4,000	3,000- 4,000
Bassac River	Phnom Penh - Junction of Vam Nao Pass		Yes - but not possible by sea-going ships	20	50
River	Vam Nao Pass - South China Sea	188	Yes - navigable sea-going ships	5,000	5,000- 6,000
Tonle Sap	Phnom Penh - 5km South of Kampong Chhnang	94	Yes - navigable by sea-going ships	1,000	2,000
(Cambodia)	Kampong Chhnang - Chhnoc Trou	46	Yes - with size limitations at low water	20	150
	Chhnoc Trou - Chong Kneas109	109	Yes - with size limitations at low water	20	150
Mekong Delta Waterways	Dense network of man-made canals, natural creeks and Mekong tributaries, with a total navigable length of 4785 km	4,785	Yes - Vessel size restrictions within this network vary from 10-300DWT		
	Se-kong - Mekong tributary (Lao PDR and Cambodia)		Yes - this waterway is navigable between the Lao PDR and Cambodia, providing an alternative international transit corridor to the Mekong which is non-navigable through the Khone Falls		

Source: Master Plan for Waterborne Transport on the Mekong River System in Cambodia, Final report (Volume 1 Main Report, Draft), September 2006, Belgian Technical Cooperation

Table 4-2: Maximum navigable vessel size in the Mekong River basin

	Mekong Mainstream up to Phnom Penh	Mekong River, Phnom Penh to Kampon Cham	Tonle Sap, Phnom Penh to Siem Reap
Petroleum	Tanker barges 1,000 DWT / 4.0m draught	-	-
Container	Barges 1,900 DWT (120TEU) / Draught 3.8m	-	-
General Cargo	Barges 1,500 DWT / Draught 4.0m	-	-
Tourist Cruise Vessels	50-65 passengers Draught 1.5m	-	50-65 passengers Draught 1.5m
Speedboats	25 passengers shallow draught	-	25 passengers shallow draught

Source: Master Plan for Waterborne Transport on the Mekong River System in Cambodia, Final report (Volume 1 Main Report, Draft), September 2006, Belgian Technical Cooperation

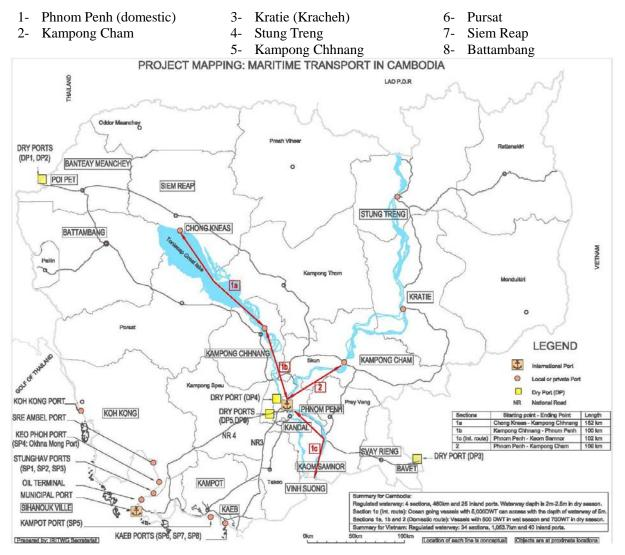
4.3. Vessels and Traffic

During the 1980s most commercial river transport in Cambodia was handled by the River Transport Company (RTC) a semi-commercial joint venture between Government and a private company. The volume of cargo handled was about 80-100,000 tonnes per year (some 30 million tonne-km) carried by a total of 32 vessels ranging from 120 tonnes to 1,120 tonne. Although there are no proper shipyards wooden boats of up to some 150- tonne capacity are built along the river banks by local carpenters and are generally of good workmanship. Engines and other equipment can be bought at the market in Phnom Penh. Half of all boats currently in commercial traffic are less two years old. Almost all are operated by the respective owners with the help of employed crews. The boats are registered, inspected and taxed by the provinces in which they are based.

A few specialized passenger liners serve the routes to Kompong Cham and to Siem Reap, but most commercial passenger traffic is undertaken over short distances and by smaller craft. For vessels of 20 tonnes and up, serving the longer routes, most of the revenues by far are derived from goods transport. The main commodities carried are timber and agricultural produce to Phnom Penh; and foodstuffs and household goods from Phnom Penh.

4.4. Inland Water Ports

More than 3.9 million Cambodian living along the Inland Waterways networks in Cambodia, which consist of 3 main artery: a) Mekong River (upstream to Lao P.D.R and down stream to Vietnam, b) Basac river (to Vietnam) and c) Tonle Sap river (Including Tonle Sap great lake to Siem Reap port). These three major waterway transport line run across 6 provinces:



Source: Master Plan for Waterborne Transport on the Mekong River System in Cambodia, Final report (Volume 1 Main Report, Draft), September 2006, Belgian Technical Cooperation Figure 4-1: Maximum navigable vessel size in the Mekong River basin

The most important domestic ports are in Phnom Penh and at Kompong Cham, Kratie and Stung Treng on the Mekong, and Kompong Chhnang, Chnnok Trou, Krakor and Siem Reap on the Sap river and lake. Thus the Mekong is important both for internal journeys between the provinces and for the distribution of goods via Phnom Penh port. Traffic is transshipped from ocean-going to smaller vessels in Phnom Penh.

1) Phnom Penh Port

There are two domestic ports in Phnom Penh, situated side-by-side at Km 3 north of the city, sandwiched between Road 5 and the River Sap. The most active and congested area is the northerly one, run by Phnom Penh Municipality. The adjoining southerly site comes under the jurisdiction of the main Phnom Penh port, under MPWT. The site is a temporary one, to which the ports were moved in December 1993. The previous area in the city centre, south of Port No. 2, was cleared to make way for a linear park along the river bank. Earlier, in 1991, Port No. 2 was designated for international rather than domestic use, because of congestion at Port No. 1.

2) Kompong Cham Port

Kompong Cham is one of the most important provinces in Cambodia, situated on a cross-roads of two main trading routes: north-south along the Mekong from Laos to the sea., and east- west between Thailand and Vietnam along the historic route via Siem Reap. It is growing quickly and is an important centre for the rubber plantations. Much of the transport to and from Phnom Penh is by river. Apart from the Road 7 ferry, there is a passenger landing and a 10 m long pontoon for barges up to about 400 tonne capacity. During the dry season the pontoon is grounded and the river bank is used. There is also a warehouse with a covered area of 550 sq.m, said to have a capacity of about 600 tonnes. Across the river from the town, on the left bank, there is some 5,700 sq.m of open storage area.

3) Kratie Port

As Road 7 is very poor and indirect, most of the current traffic between Phnom Penh and Kratie is carried by river. Kratie is a provincial capital and another important centre for the rubber trade. The port has a 35m long pontoon, used only in the rainy season, and a 1,000 sq.m warehouse said to have a capacity up to 5,000 tonnes.

4) Stung Treng Port

Stung Treng is an important regional centre, located where the Sekong joins the Mekong and also with road access both to Laos (Road 7) and the Vietnam (Road 78). A ferry brings the traffic along Road 7 across the Sekong, but is not much used in the present security situation. The Sekong and its tributaries San and Srepok provides the only means of access to large parts of the Stung Treng and Rattanakiri provinces. Some 130 vessels are registered in Stung Treng including about 50 in the range 10-35 tonnes. There are no dedicated port facilities, however. The river banks have to be used, or during the low water season - the temporary jetty provided for the ferry.

5) Kompong Chhnang Port

Kompong Chhnang is on the Tonle Sap River, between Phnom Penh and the Great Lake. It has a fishing port at Chhnok Trou and is also a market town for a rather large area on both sides of the Sap river, and lake. Much of the boat traffic transships between road and river, for journeys to/ from Phnom Penh. The port facilities are congested, with a large adjacent market area, and the whole area needs improvement and paving. At present, however, the function of the port is more of a provincial one than a national one, as larger vessels cannot enter the lake at low water.

6) Pursat Port

It has a fishing port at Krakor, which is an important site at the south-east corner of the Tonle Sap Lake. It is important for fishing but also as transshipment point between boats and road transport for journeys between Siem Reap and Phnom Penh. Unlike the River Sap the lake is navigable the whole year and is used both for passenger and goods traffic. Most of this traffic uses Road 5 to and from Phnom Penh.

7) Siem Reap Port

The port for Siem Reap is located 5 km from the city and can only be used at high water. During the dry season the water level may be as much as 10 m lower and up to 11 km from the port. An access road (which is totally inundated at high water) then connects the town to the lake. A temporary wooden port is constructed at the beginning of each dry season but is destroyed together with any improvements to the access road as the water rises. There are also various mooring places along the access road for intermediate water levels. The port is mainly used for goods traffic to/from Phnom Penh either directly via the Tonle Sap River or with transshipment in Krakor or in Chhnok Trou in the southern end of the lake. Some 12 passenger vessels also ply the route and there are some new express services for tourists to Angkor Wat.

8) Battambang Port

The port of Battambang is located right in the middle of the town and it could only be used at high water (July – November). Even though in rainy season (high water level), the boat has to navigate through shallow and narrow places. Tourists are the main passenger. Local passenger tends to travel by road due to the improvement of national road linking Battambang to the rest of the country.

4.5. Regulated Waterway¹ in Cambodia

Phnom Penh's port is on the Mekong River so access is through the delta in Vietnam and through Ho Chi Minh City. In regard condition, to get access to the sea, Cambodia has to negotiate with the Vietnamese. The negotiation on regulated waterways and transit routes started in late 90's and it was on 17th December 2009 that the Agreement had been signed in Phnom Penh. Transit routes² between Vietnam and Cambodia could be made by the following routes:

- The Mekong/Tien River route via the Cua Tieu up to Phnom Penh Port follows regulated waterways No. 1a, 1b, 1c, 1d, and 1e in Vietnam and No. 1c and 1b in Cambodia and vice versa.
- The Bassac/Hau River route via the Cua Dinh An and further via the Vam Nao Pass and the Mekong/Tien River up to Phnom Penh Port follows regulated waterways No. 2a.3, 2a.2, 2a.1, 1c, 1b and 1a in Vietnam and No. 1c and 1b in Cambodia and vice versa.

The critical section for the Mekong route which is preferred by Cambodia is the river mouth with a depth of only 2.4 m during low tide and 4.5 m during the average high tide (allowing vessels up to 2,000 and 4,000 dwt respectively).

Table 4-3: Regulated Waterway in Cambodia

Section	Name of Waterway	Starting Point – End Point	Length (km)
1a	Tonle Sap Lake	From Chong Kneas to Kampong Chhnang	152 km
1b	Tonle Sap	From Kampong Chhnang to Phnom Penh	100 km
1c	Mekong River	From Phnom Penh to the Kaom Samnor/Vinh Xuong border gate	102 km
2	Mekong River	From Kampong Cham to Phnom Penh	106 km
			Source: MPWT

4.6. Inland Waterway Transport ports

Under the Agreement between Royal Government of Cambodia and the Socialist Republic of Vietnam, local trade could utilize the freedom of navigation³ and could call at 25 ports in Cambodia and 40 ports in Vietnam. Most of the ports are privately own by mostly fuel or import-export related companies.

No.	Name of the	Ownership	Rivers	Type of Cargo	River Class.	Specifications		
	Ports/Terminals/Port Groups					Length (m)	Width (m)	Depth (m)
1.	Conventional and Passenger floating Piers. (TS1)	PPAP	Tonle Sap	General cargo, Passenger	Unspecified	45	15	5.3
2.	Conventional (TS3) Container terminal	PPAP	Tonle Sap	General cargo, terminal	Unspecified	300	20	6.3
3.	Domestic terminal (TS5)	PPAP	Tonle Sap	General cargo	Unspecified			4.5
4.	Sokimex Floating Pier (TS7)	Sokimex Co.ltd	Tonle Sap	Fuel	Unspecified	30	7	4.6
5.	Sokimex Floating Pier (TS9)	Sokimex Co.ltd	Tonle Sap	Fuel	Unspecified	15	6	4.0
6.	Terminal km 6 (TS11)	Green Trade Co.ltd	Tonle Sap	General cargo	Unspecified	40	5	4.0
7.	Prek Pneou Pier (TS15)	Siem Gas Co.ltd	Tonle Sap	Gas	Unspecified	Two piles		5.0
8.	Tela Terminal (TS17)	Tela Co.ltd	Tonle Sap	Fuel	Unspecified	30	8	4.6
9.	Bright Victory Pier (TS19)	Bright Victory Co. ltd	Tonle Sap	Fuel	Unspecified	25	6	4.6
10.	Men Sarun terminal (TS21)	Men Sarun Co.ltd	Tonle Sap	General cargo	Unspecified	200	15	5.0
11.	Kampong Chhnang Port	MPWT	Tonle Sap	Domestic General cargo	Unspecified	20	6	4
12.	Siem Reap Port (Chong	MPWT	Tonle	Domestic General	Unspecified			

¹ 'Regulated waterways' means the waterways and stretches of waterways belonging to the Mekong river system within the respective territories of Cambodia and Vietnam, which are listed in *Table 4-3* and **Error! Reference source not found.** or any other waterway jointly designated by Cambodia and Vietnam.

² 'Transit routes' means those parts of the regulated waterways which are open to maritime vessels engaged in transit transportation

³ Freedom of navigation comprises the right to use the ports, terminals and port groups as specified in *Table 4-4* and **Error! Reference source not found**. Competent Authority of either Cambodia or Vietnam may declare the opening additional ports, terminals and port groups. Such a declaration shall be notified to the other party through the Mekong Navigation Facilitation Committee.

No.	Name of the	Ownership	Rivers	Type of Cargo	River Class.	Sp	S	
	Ports/Terminals/Port Groups	_				Length (m)	Width (m)	Depth (m)
	Khneas)		Sap	cargo, passenger				
13.	Mekong Shore berth (Bright Victory Branch)	Bright Victory & Mekong Petroleum Co. ltd	Upper Mekong	Fuel	Unspecified			5.5
14.	Prek Anchanh Shore, Berths. (UM1)	PPAP	Upper Mekong	Wood products	Unspecified			5
15.	Tonle Bet Shore Berth (UM2)	PPAP	Upper Mekong	General cargo	Unspecified			5
16.	Kampong Cham, Domestic terminal (UM3)	PPAP	Upper Mekong	General cargo, passenger	Unspecified			4
17.	Dey Eth Terminal (LM5)	PPAP	Lower Mekong	General cargo	Unspecified	35	20	14
18.	Total Floating Pier (LM11)	Total Co. ltd	Lower Mekong	Fuel, Gas	Unspecified	30	6	10
19.	<u>New container terminal</u> (LM17)	<u>PPAP</u>	<u>Lower</u> Mekong		<u>Unspecified</u>			<u>10</u>
20.	Petronas Floating Pier (LM19)	Petronas Co.ltd	Lower Mekong	Fuel	Unspecified	30	6	14
21.	Prek Ksay floating Pier	LHR Asean Investment Co.ltd	Lower Mekong	Fuel	Unspecified	20	6	2
22.	Sokimex Prek Ksay Pier (LM2)	Sokimex Co.ltd	Lower Mekong	Fuel	Unspecified			3
23.	Neak Loeung	PPAP	Lower Mekong	General cargo	Unspecified			4
24.	Asia Flour Mill Corperation Shore Berth (TB3)	Asia Flour Mild Co.ltd	Lower Mekong	General cargo	Unspecified			6
25.	Chak Angre Floating pier (TB5)	EDC, Chak Angre	Tonle Bassac	Fuel	Unspecified	25	6	4

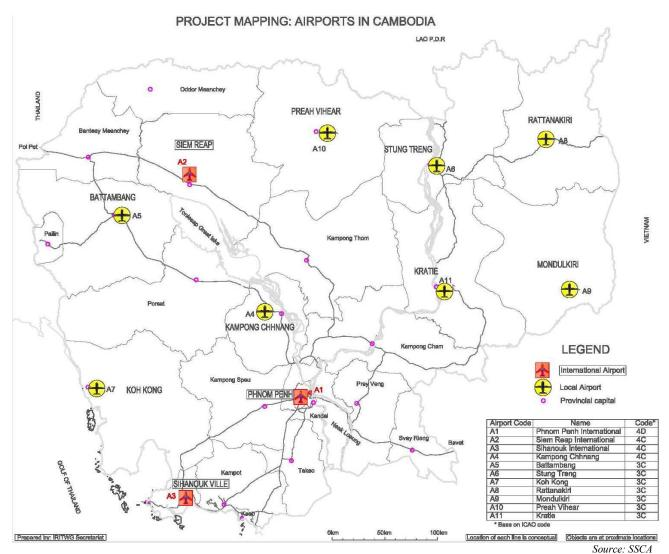
Note: Port written in italic indicated it's progress is in development (expect to be completed).

5. AIR TRANSPORTATION 5.1. Background

Cambodia has 3 international airports, 9 local airports and dozen of airfields. Most were built pre and during world war two to serve the commercial and war effort. Air transport service ceased to function during the Khmer Rouge period (1975-1979). Since 1980, air service started to operate with limited capacity due to budget constraint, human resource and security. In 1998, to counter Asian economic crisis, the open sky policy was introduced so that foreign flight could be made directly to Siem Reap without stopping over in Phnom Penh. Following the introduction of liberal open sky policy, the State Secretariat of Civil Aviation (SSCA) had signed air services agreement (ASA) and memorandums of understanding (MOU) with 22 countries.

State Secretariat of Civil Aviation Established under:

- Royal Decree(Kram) SH RDC 0196 on the formation of State Secretariat of Civil aviation (SSCA) dated 24 Jan 1996,
- Sub-decree (SDC) No.12 on the organization and functioning of State Secretariat of Civil aviation (SSCA).
- Civil Aviation Law promulgated on 19 Jan 2008.
- Civil Aviation Regulations.



5.2. Present State of Airports

Figure 5-1: Location of Airports in Cambodia

There are 11 airports in Cambodia, but regular flights are only available at 2 airports: Phnom Penh and Siem Reap International Airports. The Société Concessionaire de 1'Aéroport (SCA) has been undertaking operational management of Phnom Penh International Airport since 1995, Siem Reap International Airport since 2001, and Sihanouk Ville Airport since 2006. These are under BOT Agreements between the Royal Government of Cambodia and SCA. All other airports are managed by the State Secretariat of Civil Aviation (SSCA) except for Kampong Chhnang Airport.

Airport	Runway (m) Surface/Ref. Code	ILS	Area (ha)	Owner/ Operator	Open/ Close	Remarks
International Airport						
Phnom Penh	3000x45/ Asphalt/ 4D	*	387.00	RGC/SCA	Open	ILS for RWY23 only
Siem Reap	2550x45/ Asphalt/ 4C	*	197.00	RGC/SCA	Open	ILS for RWY05, will be operated in early 2009
Sihanouk Ville	2500x34/ Asphalt/ 4C		123.84	RGC/SCA	Open	Reopened January 15, 2007. Now, in Preparation for official opening as Int. Airport (Sub-Decree No.61 had been issued on 21 st April 2009)
Domestic Airport						
Kampong Chhnang	2400x45/ Concrete/ 4C		2011.00	RGC/Air Force	Close	The Area includes military land use
Battambang	1600x34/ Bitumen/ 3C		128.68	RGC/SSCA	Open	
Stung Treng	1300x20/ Bitumen/ 3C		112.50	RGC/SSCA	Open	
Rattanakiri	1300x30/ Laterite/ 3C		48.09	RGC/SSCA	Open	
Koh Kong	1300x30/ Laterite/ 3C		125.66	RGC/SSCA	Open	
Mondulkiri	1500x30/ Laterite/ 3C		36.00	RGC/SSCA	Close	Closed since July 2007. Recently request by the private to re-open.
Preah Vihear	1400x30/ Laterite/ 3C		150.98	RGC	Close	
Kratie	1180x30/ Laterite/ 3C		112.50	RGC	Close	

 Table 5-1: Present status of airports in Cambodia

Source: SSCA

5.3. Airport infrastructure

1) Phnom Penh international airport (former Pochentong int. Airport)

It was built during world war two by force labor and later was upgraded to international standard. The existing structure comprises a newly built taxi way, a single asphalt runway of 3,000 metres (9,843ft) long by 40 metres wide, a rigid concrete apron, air traffic control, operations/administrative building and other basic ancillary facilities. There is also military traffic at Phnom Penh International Airport (south campus). The management of Phnom Penh international airport is under private company, Société Concessionaire d'Aéroport (SCA)¹, who obtained a concession from the government on 6th July 1995.

Table 5-2: Phnom Penh International Airport infrastructure

Elevation AMSL	Coordinates	Website	Direction	
40 ft / 12 m	11°32′47″N104°50′38″E	http://www.cambodia-airports.com/index.php	05/23	
	11.54639°N 104.84389°E			
	I	nfrastructure		
	city: 2 million pax	• Check-In counters: 22		
• Visa, Immigration and Customs counters: 30				
	Vaiting lounges: 1300 m ²	• Number of gates: 4 with aerobridges,	2 with bus	
	TP Lounge: 250 m ²	access		
	ood & Beverage: 350 m ²	Baggage conveyors: 2 (International)		
o D	outy Free: 700 m ²	• Car parking: 380		
Seat capac	city: 360			
		Source: 1	DAFIF & SSCA	

2) Siem Reap International Airport

This airport is located about 8km North – West of Siem Reap capital. It has a total area of 195ha. It has the access to NR6. This airport serves as a main entrance for international tourist who come to visit Angkor Wat.

¹ 70% owned by Groupe GTM and 30% by Muhibbah Masterron of Malaysia

Likewise Phnom Penh International Airport, Siem Reap International Airport is also under the Société Concessionaire d'Aéroport (SCA). Under "Open Sky" policy, international flight could be made directly to this airport.

Elevation AMSL	Elevation AMSL Coordinates		osite	Direction
60 ft / 18 m	13°24′38″N 103°48′46″E	http:	//www.cambodia-	05/23
	13.41056°N 103.81278°E	airpo	orts.com/	
	Ι	nfrast	ructure	
• IATA code:	REP; ICAO code: VDSR	0	Perpendicular taxiway (tax	iway A): 1 (length: 240
 Airport cate; 	gory: 4 C		meters; width: 20 meters an	d 10 meters of shoulders).
 International 	l terminal: 13,000 square		Parallel taxiway (taxiway E	B): 1 (length: 600 meters;
meters (w	vith possible extensions).		width: 23 meters and 15 met	ers of shoulders)
U	pacity: 1.5 million passengers	0	Number of stands: 16	
 Domestic ter 	rminal: 700 square meters	0	Navigation aids and visual a	ids:
 Airlines regulation 	ularly operating: 16 (Air Asia,		 ILS 	
Air Macau,	, Asiana Airlines, Bangkok		 VOR/DME 	
Airways, C	hina Eastern Airlines, China		 NDB 	
Southern A	Airlines, Far Eastern Air		 PAPI 	
Transport,	Hong Kong Airlines, Japan	0	ICAO level: 8	
Airlines, Je	tstar Asia, Korean Air, Lao	0	Equipment: 3	
Airlines, M	alaysia Airlines, Siem Reap	0	Vehicles: 1 fire truck	
Airways, Sil	k Air, Vietnam Airlines).	0	Ambulance: 1	
 Runway length 	• Runway length: 2,550 meters		Cargo Terminal: total surface	e area is 649 sq.m
 Runway wid 	lth: 45 meters, with shoulders			
2.5 meters w	vide each			

Table 5-3: Siem Reap International Airport infrastructure

Source: DAFIF & SSCA

3) Keng Kang airport (or Sihanouk Ville International Airport)

Sihanouk Ville International Airport (IATA: KOS, ICAO: VDSV), located 18 km east of Sihanoukville, is Cambodia's third international airport. The airport is also known as Kang Keng Airport. The IATA code KOS dates from Sihanoukville's former name Kompong Som. The airfield was originally constructed in the 1960s with assistance from the Soviet Union. After a long period of dormancy during and after the Khmer Rouge era, the airport formally reopened on 15th January 2007. The airport's runway is being extended to 2,200 meters, which will allow it to accommodate jet airplanes such as the Boeing 737.

Table 5-4: Sihanouk Ville International Airport infrastructure

Elevation AMSL	Coordinates			Website	Direction
40 ft / 12 m	10°34′48″N 103°38′13″E	http://www.cambodia-		http://www.cambodia-	-
	10.58°N 103.63694°E			airports.com/index.php	
	I	nfrast	ructure	· · · · · · · · · · · · · · · · · · ·	
General information	ion	Airf	ield		
 Total land are 	ea: 682 ha	0	Runway length: 2,500 meters		
 Airport categ 	ory: 3 C	0	• Runway width: 40 meters		
 International 	& domestic terminal: over	0	• Perpendicular taxiway: 1		
1,000 square	meters	0	• Number of stands: 5		
Rescue and Fire F	ighting	0	Navigation	aids and visual aids:	
• ICAO level: 5			 VOR/DME 		
 Equipment: 1 	firefighting vehicle		 NDB 		
			 PAPI 		

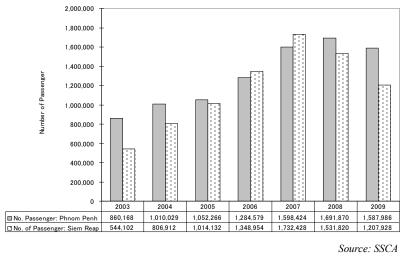
Source: DAFIF & SSCA

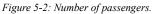
5.4. Present State of Airport Usage

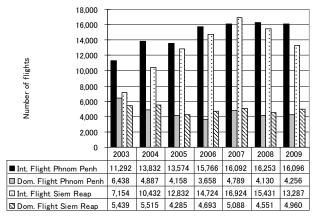
The usage of international airports has been increasing yearly owing to the increase of tourist demand.

The number of international flights per year varies from year to year, and during 5 years between 2003 and 2009, it has increased approximately 1.4-fold at Phnom Penh International Airport and approximately 1.9-fold at Siem Reap International Airport. The number of domestic flights, on the other hand, has been decreasing on the whole.

The number of international flight passengers has been increasing yearly (except in 2009) at Phnom Penh International Airport, and has marked 1.5 million in 2009. When combined with the number of domestic flight passengers, the airport is used by a total of some 1.6 million passengers a year.

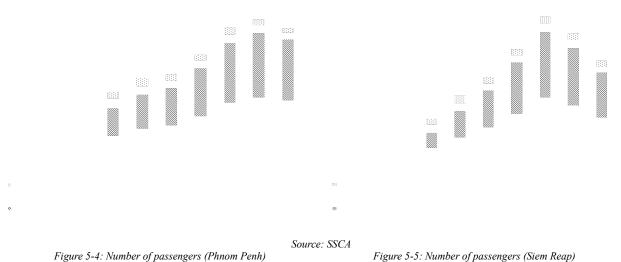






Source: SSCA.

Figure 5-3: Number of flights Domestic flight passengers have been significantly decreasing since 2005.



At Siem Reap International Airport, the number of international flight passengers has been rapidly increasing in the last 5 years. In 2007, it accommodated the largest number of passengers of all airports in Cambodia, exceeding even Phnom Penh International Airport. However, both in 2008 and in 2009, Siem Reap International Airport was surpassed by Phnom Penh International Airport, in terms of number of passengers. Also, like Phnom Penh International Airport, the number of domestic flight passengers has been decreasing.

5.5. Airport Development Plan

The following were projects that had been carried out by the SSCA in 2009.

Phnom Penh International Airport **Siem Reap International Airport** New VIP building (400 m2) Escalator including civil works 0 0 Extend GH roof (1400m2) New hangars and offices for GH (1500m2) 0 0 Extend Cargo export storage (2000m2) Workshop for MTN (600 m2) 0 0 Extend Maintenance storage(200m2) Airport fire fighting additional water tank 0 0 Renovation of cargo, custom cam and forwarders Widening of the shoulders all along the runway 0 0 offices, for offices, lockers, archives rooms and Widening of taxiway A 0 Car park improvement stores 0 Drainage and Canal rehabilitation 0 Helistation 0 Drainage improvement (7300ml) Shop: 100m2 extension terrace 0 0 Current terrace transformed in shop 0 **Sihanouk Ville International Airport** Service and access roads 0 Fencing for the new bought areas + former fence 0 to be removed

Table 5-5: Projects that had been carried out by the SSCA in 2009

Source: DAFIF & SSCA

In collaboration between MPWT and SSCA, the following activities are to be carried out in 2010:

- New CNS/ATM (Master Plan Study on Communication, Navigation and Surveillance/Air Traffic 0 Management System)
- Collect airport condition information at: Kep, Kampot, Kampong Chhnang, Porsat, Banteay Meanchey, 0 Oddar Meanchey, Rattanakiri, Kampong Thom, Stung Treng, Preah Vihear, Mondulkiri, Kraties, Kampong Cham, Battambang, Pailin, Koh Kong and Svay Rieng.

